# **Revised Local** 2018-2033 Development **Plan** January 2020 Cyngor Sir Gâr Carmarthenshire

#### 1. Introduction

#### **Purpose of this Paper**

- 1.1 This paper is the second iteration of the Role and Function Paper which was first published as background evidence to the Pre-Deposit Preferred Strategy in December 2018. This paper seeks to elaborate on previous evidence and informs the considerations of spatial framework and growth distribution. In this respect, this paper should be read in conjunction with the Housing Distribution Paper
- 1.2 The first part of this paper provides an overview of the background evidence, including the LDP monitoring reports, and other Corporate or external strategies, which has allowed the Local Authority to understand the role and function that settlements make within the county. Itidentifies those settlements that are not delivering their intended levels of growth within the Adopted LDP.
- 1.3 In elaborating upon the performance of such settlements in developmental terms, there has been an opportunity to consider a whole range of strengths and weaknesses of existing evidence on the settlement hierarchy, and to also consider factors such as scale, capacity, spatial context, local "nuances" and character. This has provided an evidence base for discussion with key stakeholders and is reflected within this Paper.

- 1.4 The above "audit" will allow the Paper to provide a wider "scene setting" exercise in terms of role and function, and proceeds to frame a wider discussion as to the most appropriate method of classifying a settlement's potential contribution within the revised LDP.
- 1.5 In considering a settlement hierarchy for the revised LDP, this paper considers the rationale of adopting a character area / cluster approach rather than what has traditionally been considered through a 'top down' approach based on key services and facilities.
- 1.6 A character area / cluster approach seeks to acknowledge contrasting spatial features and the respective contributions of individual settlements within these areas. Achieving a consensus in relation to such matters would provide a strong foundation for engendering local ownership of the Plan which supports the development of the Preferred Strategy.

#### 2. Setting the Scene

#### **Spatial Portrait: A County of Contrasts.**

- 2.1 Carmarthenshire is a diverse County with the agricultural economy and landscape of the rural areas contrasting with the urban and industrial south-eastern area. However, as a primarily rural County, the Unitary Authority has a population density of just 78 per km², with only Powys, Pembrokeshire, Gwynedd and Ceredigion being more sparsely populated. This is compared with 140 persons per sq. kilometre for Wales as a whole. The distribution of the population is more apparent in rural Carmarthenshire than it is in the south and east of the County where 65% of the population reside on 35% of the land.
- 2.2 The County is well positioned on the A40, A477 and A48 trunk roads. Their connections to the west provide links to the Irish ferry ports, with the M4 providing a strategic linkage to the east. This east-west link is further emphasised by the West Wales railway line which extends from Swansea (and the wider rail network including London) through to Pembrokeshire via Carmarthen and Llanelli. Going north, the A40 and A483 leads to Mid-Wales, and supported by the Heart of Wales Railway line

- 2.3 The richness of Carmarthenshire's natural and historic environment is renowned, with a range of designations present. Agriculture dominates the rural areas of Carmarthenshire with the agricultural industry and in particular dairy and sheep farming establishing the County as one of the most important agricultural areas in Wales.
- 2.4 With respect to the adopted LDP, Figure 1 below indicates the strategic option which is based on the principles of sustainable development. The main urban centres of the County include Llanelli, Carmarthen and Ammanford / Cross Hands, and a large proportion of the existing housing and employment provision is within these established areas. These settlements demonstrate sustainability and accessibility attributes, particularly in terms of important transport routes (including road/rail) as well as services (e.g. healthcare, retail and education). These areas are where the majority of the County's population reside.



Figure 1 - Adopted Carmarthenshire Local Development Plan – Key Diagram

2.5 The urban centres are supported by a range of settlements of differing sizes which make an important contribution to the social, economic and environmental fabric of the County. The diverse nature of these communities, both in terms of spatial characteristics and their overall role and function, make them an integral part of the County. For example, the post-industrial Amman and Gwendraeth Valleys are seen as key linguistic heartlands, whilst the Laugharne / Pendine areas offers a visitor economy contribution.

2.6 There are also a series of settlements that fulfil a cross border role such as Newcastle Emlyn, Llanybydder and Pontweli, and therefore consideration has been given to these areas within the existing LDP.

#### 3. Population and Household Composition

- 3.1 With a population of 187,568 in 2018, Carmarthenshire is home to approximately 6% of Wales' total population, making it the fourth largest Unitary Authority in Wales (after Cardiff, Swansea and Rhondda Cynon Taff).
- 3.2 The Brecon Beacons National Park covers approximately 9% of Carmarthenshire, with approximately 1% of Carmarthenshire's population estimated to reside within the National Park.
- 3.3 Since 2001, Carmarthenshire's population has increased by +13,916 people, an 8% increase in seventeen-years. Higher annual population growth (averaging +0.7% per annum) was recorded pre-2008, with notably lower annual growth recorded thereafter (averaging + 0.2% per annum). The make-up of the population increase within the county is from the following outcomes:
  - Natural Growth is negative more people are dying than being born;
  - Inflow from internal migration has been the dominant driver of population change;
  - Net migration high up to 2008, and then low. Since 2013/14, population change has been increasing with a sharp increase

- in the level of net inflow, reaching approximately +1600 in 2017/18 and showing a significant increase of over 700 compared to the previous year.
- Large net outflow of 15-19 year olds as they go to university elsewhere with a small return flow of 20-24 ages;
- A net inflow is recorded in all older (65+) age groups,
   contributing to Carmarthenshire's ageing population profile;
- The percentage of +65 years old increased from 19% to 23%;
- International migration averaged +291 persons per year since 2001/2002.
- 3.4 In considering past population and household trends and their relationship in supporting future projections, the Population and Distribution paper sets out the rationale and framework for considering a preferred housing requirement figure for Carmarthenshire within the Revised LDP. This evidence base will also support the consideration for the settlement framework and the distribution of housing growth within each of the clusters.

### 4. The LDP Settlement Hierarchy: An Evidence Based Review

- 4.1 This section will undertake a review of evidence, notably in terms of the delivery of housing and employment, and it is supported by the contents of the Annual Monitoring Reports of the current Adopted LDP, the Joint Housing Land Availability Study and the Employment Land Review.
- 4.2 The hierarchy of settlements identified within the Adopted LDP is across four tiers consisting of three Growth Areas (Llanelli, Carmarthen and Ammanford /Cross Hands), six Service Centres, eleven Local Service Centres and 42 Sustainable Communities which consists of some 135 villages.
- 4.3 As referenced elsewhere within this Paper, the hierarchy sought to reflect the respective standing by virtue of scale, its role and function and this was supplemented by a scoring matrix centred on key services and facilities, along with environmental characteristics. Development was distributed across each of these settlements, however in summary, many settlements have developed at a greater pace than others. The reasons for this may be due to the housing and employment market being more buoyant in certain settlements, or that the wrong site is allocated within that settlement.

#### Housing Delivery Large Sites

4.4 Table 1 shows the number of residential units which have been completed during the current Adopted LDP period up to, and including the year 2018/2019 on large sites (>5 units).

Tier	200 6 /200 8	2008/ 2009	20 09 /20 10	20 10/ 20 11	20 11/ 20 12	20 12/ 20 13	20 13/ 20 14	20 14/ 20 15	20 15/ 20 16	2016/ 2017	201 7/ 201 8	2018 /2019	Total
Tier 1	304	182	16 0	35 6	19 5	24	30 3	30 5	39 9	320	264	181	3211
Tier 2	166	30	27	54	14	15	11	62	29	10	5	1	424
Tier 3	76	24	10	25	17	20	27	30	13	57	56	38	393
Sustain able Commu nities	101	27	10 3	12 8	50	40	38	32	75	39	81	57	771
Total	647	263	30 0	56 3	27 6	31 7	37 9	42 9	51 6	426	406	277	4522

Table 1: Completion of Residential Units on Large Sites

- 4.5 Housing completions in 2008/09 was low at 263 units with the 2018/19 completion figure being at its lowest since 2011/12. Since the base date of the adopted LDP in 2006, the number of units completed on sites of 5 dwellings and above is averaged at 369\_units.
- 4.6 To put the table above into context, housing completions within all the Tiers in the settlement hierarchy have been accounted for since 2007. In the

graph below, it is clear that the two thirds of all housing completions have come from Tier 1 settlement, with Sustainable Communities then making up the second highest percentage of completions.

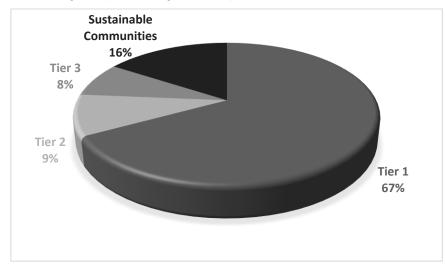


Figure 2: Total Completion of Residential Units on Large Sites since 2007 by Adopted LDP Tier

4.7 In the previous 4 years since the adoption of the Adopted LDP (2015-2019) only 45 dwellings on large sites have been completed in Tier 2 settlements, whilst 164 dwellings have been completed in Tier 3. This is in comparison to the 252 dwellings being completed in Sustainable Communities.

#### **Planning Permissions**

4.8 The pattern of housing completions set out above are also reflected in the number of permissions granted on allocated housing sites. In the 2<sup>nd</sup>

AMR 2016-2017, the Sustainable Communities saw a larger proportion of the permissions compared to Tier 2 and 3, however in general there is no consistent trend from one year to the next.

	AMR Target	Permissions 1 April 2015 - 31 March 2016	Permissions 1 April 2016 - 31 March 2017	Permissions 1 April 2017 - 31 March 2018	Permissions 1 April 2018 - 31 March 2019
Growth Areas	62%	67.3%	43.8%	64.4%	54.9%
Service Centres	10%	3.6%	9.5%	10.3%	2.6%
Local Services Centres	12%	17.1%	0.7%	15.7%	9.8%
Sustainable Communities	15%	15.2%	46%	9.6%	32.8%

Table 2: Residential Units Granted by Adopted LDP Tier on Allocated Housing Sites (%)

#### Impact on the Revised LDP

Tier 1 settlements in general have seen the highest proportion of development within the county, which indicates the housing market is more buoyant within these areas.

Consideration will need to be given to why Settlements within Tiers 2 and 3 have seen limited development. The settlement hierarchy will need to focus on the scale of development within these areas and to address the lack of delivery. This could be done through addressing the level of development proposed on each site, and the level of growth within these settlements in general.

Sustainable Communities throughout the county have shown their importance to housing delivery. Regard will need to be given to the scale of development as the settlement within this tier vary considerably in scale.

#### **Small Sites**

4.9 The completion of residential units on small sites (sites of <5 units) have only been monitored since the adoption of the current LDP in 2014. Data presented within the AMRs show the breakdown of small site completions by tier. This includes four years' worth of data. This is shown in the table below.

Growth Area	Tier 2	Tier 3	Tier 4	Total
143	31	55	177	406

Table 3

- 4.10 Small sites completions are highest within Tier 4 settlements, given the large number of settlement that fall within it, and the flexibility for growth within them. Growth Areas provide 35% of all small site completions.
- 4.11 Of more concern is the lack of development which comes from Tier 2 and Tier 3 settlements and a similar pattern of completions exists for both small site and large site completions. In terms of the balance of growth, the consideration of settlement within the new tiers and clusters of the Revised LDP is an important one.

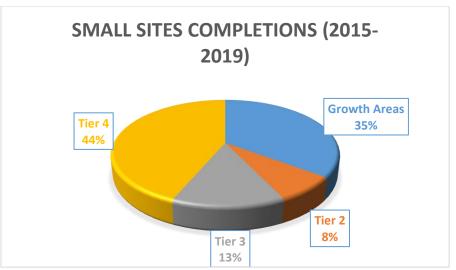


Figure 3: % of Residential Units Completed on Small Sites since 2015 by Tier

#### Impacts on the Revised LDP

The distribution of growth within the settlement hierarchy is not following the sustainable pattern of development which the Adopted LDP is seeking to achieve.

Certain settlements within Tiers 2 and 3 are not seeing any development coming forward. This could be impacted by the role they play within the wider community in terms of services and facilities, however development may be better placed in settlements which support the larger centre.

#### **Joint Housing Land Availability Study (JHLAS)**

4.12 The JHLAS is the mechanism for local planning authorities to demonstrate that they have a 5-year housing land supply by providing an agreed statement of housing land availability for development planning and development management purposes<sup>1</sup>. Carmarthenshire has a land supply of 3.5 years in the 2019 Study. Every site within the study is categorised as to when the site is likely to come forward for development<sup>2</sup>. Table 4 provides a summary of the data, by Adopted LDP tier, taken from the 2019 Study.

Tier		Units Built Since Last Study	Units Remaining	Category 1	Category 2	Category 3	Category 4
Tier Total	1	181	5708	265	2841	2602	0
GA1		5	1429	55	467	907	0
GA2		97	2622	159	1402	1061	0
GA3		79	1657	51	972	634	0
Tier Total	2	5	1437	0	1000	437	0

Tier 3 Total	34	1474	10	618	846	0
Sustaina ble Communi ties	57	1437	20	982	435	0

Table 4: Summary of Land Supply Calculations by Tier (source: 2018 JHLAS)

- 4.13 Looking at the total units remaining in the Study, 43% are classified as Category 3, while 57% fall within the 5 year supply. Each of the four tiers demonstrate different patterns of classifications, as discussed below:
- Tier 1 (Growth Areas) 54.4% of the remaining units for the tier fall within the 5 year supply. 63.4% of the units remaining in GA1 (Carmarthen) are classified as Category 3. Of the housing units in Category 3, 91% of these units fall within two sites West Carmarthen and Penymorfa. This therefore skews the overall picture of the availability of housing allocations in Carmarthen.
- 40.5% of the remaining units in GA2 are classified as Category 3, and 38.3% of the remaining units in GA3 (Ammanford/Cross Hands area) are classified as Category 3.

<sup>&</sup>lt;sup>1</sup> Technical Advice Note 1 – Joint Housing Land Availability Studies, Welsh Government (2015)

<sup>&</sup>lt;sup>2</sup> • Category 1: Sites or the phases of sites which are under construction (relating only to the area where building is in progress).

<sup>•</sup> Category 2: Sites or the phases of sites where development either can commence immediately or the constraint on development is likely to be removed so that there is reasonable time for dwellings to be completed within 5 years.

<sup>•</sup> Category 3: Sites or phases of sites where the Study Group agree that it is not financially viable to develop the site due to market conditions, but which are otherwise free from constraints. (Although Category 3 sites will not form part of the 5-year supply, their identification may assist local planning authorities, developers and landowners in finding opportunities to improve site viability and deliverability.)

<sup>•</sup> Category 4: Sites or the phases of sites where development is unlikely within 5 years by virtue of major physical constraints or other constraints as agreed by the Study Group.

- Tier 2 (Service Centres) 67% of the remaining units fall within the 5 year supply, and 33% of the remaining units are classified in Category 3.
- within the 5 year supply, where the development of sites in Burry Port, Pembrey and Whitland are likely to start.

- Tier 3 (Local Service Centres) 42.6% of the remaining units fall within the 5 year supply, and 57.4% are classified as being in Category 3.
- Sustainable Communities 69.7% of the remaining units fall within the 5 year supply, and 30.3% are classified as being in Category 3.
- 4.14 Tier 1 settlements have a high percentage of units classified as Category 3. Part of the reason for this is that there are a number of larger sites which are unlikely to come forward within the five year period, for example West Carmarthen, Penymorfa (Carmarthen), Tirychen Farm (Ammanford), Emlyn Brickworks (Penygroes), North Dock (Llanelli), Llys y Bryn (Llanelli), and Cefncaeau (Llanelli).
- 4.15 Tier 2 (Service Centres) and Tier 3 (Local Service Centres) show a trend over recent years of low completions. Tier 2, however is anticipated to deliver more units in the next 5 years as 69.6% of the remaining units fall

#### Impact on the Revised LDP

The JHLAS is an important indicator of housing delivery within Carmarthenshire, and it has shown a number of large sites not coming forward for development. It will be important to set a healthy flexibility into the components of housing supply to make sure the housing requirement target within the Revised LDP can be met.

It will be important to identify the right sites to be allocated within the plan and that they follow the housing trajectory which accompanies the Revised Plan.

#### **Delivery of Employment sites**

- 4.16 The current Adopted LDP allocates 111.13 Ha of land for employment purposes. Locations in the three Growth Areas of Carmarthen, Llanelli and Ammanford / Cross Hands make the biggest contributions to site area totals because these areas have been designated with the most employment allocations in the LDP due to their sustainable locations. These growth areas are themselves set out within the Deposit LDP as important areas for continued economic growth.
- 4.17 Since the current LDP base date, 30.06 Ha of land has been taken up on the employment land allocations, with strategic sites within the growth areas of Cross Hands and Llanelli making significant contributions to this delivery.
- 4.18 In addition to the proposed allocations, existing employment sites make an important contribution towards providing employment through for example the turnaround of businesses and the reinstatement of redundant or former use sites. The total site area of land identified for existing employment purposes within the ELR 2018 was 445 Ha. Since the adoption of the LDP in December 2014, planning permissions have been granted on 8.43 hectares of land within such locations.

4.19 The following table shows the cumulative take up of both proposed and existing employment land in all Tiers, as set out within the ELR 2018.

Location	2018 Total Area (Ha)	2018 (%)	Take up (Ha over Plan period)	% Take up
Growth Areas (Tier 1):			30.11	62
Carmarthen	51.72	9	-	
Llanelli	249.16	45	-	
Ammanford / Cross Hands	122.90	22	-	
Service Centres (Tier 2)	61.37	11	9.07	18
Local Service Centres (Tier 3)	40.38	7	6.19	13
Sustainable Communities (Tier 4)	30.35	6	3.55	7
Total for County	556ha	100ha	49ha	100%

Table 5

#### Impact on the Revised LDP

The table above shows the prominence of the Employment land provision within the Tier 1 settlements, with Carmarthen, Llanelli, and Ammanford / Cross Hands sharing 76% of the county's provision. There is a clear pattern of the settlement hierarchy having more employment land in the bigger towns and villages, where they would have a larger population base and better road infrastructure.

#### 5. The Consideration of other Strategies

- 5.1 The preparation of a development plan is underpinned by an understanding of its relationship to a range of other Plans and strategies. In this respect the development of a robust settlement hierarchy reflects to a varying extent the impact of these other strategies on the role and function of settlements.
- 5.2 The following outlines some of the current and emerging strategies which impacts on the development of the Deposit LDP This should however not be seen as being exhaustive, as a developing LDP responds to developing strategies, whilst new ones will also emerge during the preparation of the Revised LDP.

#### **Planning Policy Wales**

5.3 In terms of national policy, reference is had to the content of Planning Policy Wales –Edition 10 (December 2018) (PPW) which places a significant emphasis on the role of planning in creating a sense of place. This focus on place-making has a direct relationship with the role and function of settlements particularly through sustainability and engendering well-being in communities. It is this responsibility for development plans which will contribute towards the making of sustainable places and improving well-being.

#### **National Development Framework**

- 5.4 The Planning (Wales) Act 2015 made provision for the preparation of a National Development Framework (NDF). The Framework is to be prepared by the Welsh Government and will set out a 20 year land use framework for Wales, replacing the current Wales Spatial Plan. Once adopted, it will sit alongside PPW and will provide the strategic direction for the LDP. The preferred option for the Framework was published for consultation in July 2018 with the draft NDF published in August 2019. It is anticipated that its adoption will be in September 2020.
- 5.5 The NDF will set much of the context for how the development planning system responds and delivers at a regional and local level. Whilst it is still under development and does not directly influence the current role and function work, its progress and outcomes will be monitored and responded to.

#### Well-being of Future Generation (Wales) Act 2015

5.6 The Well-being of Future Generations (Wales) Act 2015 requires the Council as a representative of the Public Service Board to prepare a Well-being Plan. Well-being objectives have been developed by the Council. It is also noted that PPW seeks to frame the consideration of land use planning within the context of the Well Being

of Future Generations Act 2015. There is a strong emphasis on place making approaches as oppose to a "numbers focused" approach to residential development.

5.7 The preparation of the Revised LDP has and will continue to recognise the content of the Well-being of Future Generation (Wales) Act and this has been acknowledged and integrated as part of the preparation of the Preferred Strategy and its settlement framework.

#### **Swansea Bay City Region**

- 5.8 At a regional level, Carmarthenshire is part of the Swansea Bay City Region which also encompasses the Local Authority areas of Pembrokeshire, City and County of Swansea and Neath Port Talbot. The £1.3 billion Swansea Bay City Deal was signed in March 2017. It is claimed that the deal will transform the economic landscape of the area, boost the local economy by £1.8 billion, and generate almost 10,000 new jobs over the next 15 years. There are 2 specific projects identified for Llanelli and Carmarthen both of which have been recognised within the Preferred Strategy as strategic sites.
- 5.9 The economic and demographic implications arising from the investments from the City Deal have been recognised within the Preferred Strategy. It is also clear that there will be inevitable spin off

benefits across communities. In this respect the Preferred Strategy recognises the focus of the projects in the Principal Centres, but it also acknowledges that there may be positive impacts to settlements lower within the hierarchy. The Plan will therefore, seek to respond to the opportunities arising as part of the preparation of the Deposit Revised LDP, such as provision for small businesses which could arise from the creative industries sector

## Transformations: A Strategic Regeneration Plan for Carmarthenshire – 2015-2030

5.10 The Transformations: A Strategic Regeneration Plan for Carmarthenshire – 2015-2030 by the Council's political administration, provides a 'game changing' opportunity to capture opportunities for growth and investment. It aims to boost the local economy and create 5,000 jobs across the County by 2030. Whilst being mainly thematic in nature, it does have a spatial dimension in terms of highlighting strategic sites and 6 key transformational projects. In this respect the role and function paper and the Preferred Strategy recognises its strategic objectives, and acknowledges the investment and economic potential.

#### **Moving Forward in Carmarthenshire**

5.11 Within "Moving Forward in Carmarthenshire: the next 5-years (2018)", the Council has identified almost 100 priority projects, schemes or services that it wants to deliver over the next five years to make Carmarthenshire "the best place to live, work and visit". There is an emerging new Corporate Strategy 2018-2023 –"Moving Forward in Carmarthenshire".

#### **Modernising Education Programme**

- 5.12 In 2005, the Council adopted its Modernising Education Programme (MEP). The aim of the MEP is to ensure that the network of schools meet current and future needs, and that it does so in a strategic and operationally effective way. In doing this, the MEP identifies future requirements for investment to ensure the delivery of suitable and sufficient provision of school places and sets out future investment plans in a coordinated and structured manner.
- 5.13 The Council's MEP is an ambitious and progressive strategic approach which delivers a series of high quality education facilities across the County. In developing this role and function paper regard has been had to the work already undertaken to date, and it also considers what is known to be programmed for the future.

#### **Affordable Homes Delivery Plan**

- 5.14 The Affordable Homes Delivery Plan 2016 2020: sets out the Council's five year vision for maximising the supply of affordable homes within the county. The programme has delivered on its target of over 1000 additional affordable homes over five years, with a total investment exceeding £60m. It detailed how and where more homes will be delivered and what resources will be used and how more could potentially be accessed. It targets help where the need is highest, in both urban and rural areas.
- 5.15 The Affordable Homes Delivery Plan breaks the county up into four action areas, and each has a delivery strategy. They action areas include:
  - Carmarthen and the West Action Area
  - Carmarthenshire Rural and Market Towns Action Area
  - · Ammanford and the Amman Valley Action Area
  - Llanelli and District Action Area
- 5.16 The Llanelli and District area is identified as having the most housing need. This follows a simple pattern that where the most populous areas of the county are, the higher the need. Since April 2016, of the 532 affordable homes that have been delivered within

Carmarthenshire, 41% of them have been within the Llanelli and District Area.

5.17 In providing affordable homes in order to meet the housing need, the location of settlements within the settlement hierarchy will be an important consideration. In addition, sustainability factors such as public transport provision, the proximity to employment provision and reducing the need for car journeys will be significant to support other elements and objectives of the Revised LDP

#### **Task and Finish Groups**

5.18 There is an increasing corporate emphasis on developing an understanding of the potential contribution of rural areas, with a Task and Finish Group established. This Paper may offer opportunities to contribute towards their discussions as part of a high level review.

#### **Local Housing Market Assessment**

5.19 The 2019 LHMA seeks to consider the state of the whole housing market within the county including an assessment of the need for affordable housing of different tenure and the differing needs of communities which includes the housing requirements of older people, student, people with disabilities and local housing needs for market housing. The LHMA data is broken into four 'Action Areas', comparable to that within the Affordable Homes Delivery Plan. It seeks to understand numerically the housing need within the county. This information will

shape the type of developments that are required within the county to meet that need, and more importantly the location of this need. This would help to inform the hierarchy set out within the spatial framework of the Revised LDP.

#### **Rural Housing Market Assessment**

- 5.20 The Rural Housing Market Assessment is a bespoke study of the need for affordable housing rural Carmarthenshire with the specific aim of directing new build housing to where it is needed. It looks to understand the housing market dynamics and drivers and provides a review of the characteristics of the rural dwelling stock.
- 5.21 Similar to the LHMA, the information gathered from the rural study will shape the type of developments that are required within rural parts of the county to meet that need, and more importantly the location of this need. This would help to inform the hierarchy set out within the spatial framework of the Revised LDP.

#### Impact on the Revised LDP

Each study highlighted within this chapter will play a role, one way or another in shaping the Revised LDP.

Adherence to other plans and strategies is an important element of LDP, in particular to the Tests of Soundness (Test 1) set out within the Development Plans Manual.

#### 6. Role and Function: The Revised LDP

6.1 In considering the spatial options and settlement framework for the revised LDP, the Deposit Plan identifies a series of geographical clusters which support a hierarchy of settlements. This is identified within the Spatial Framework and Supply Topic Paper, which should be read in conjunction with this document.

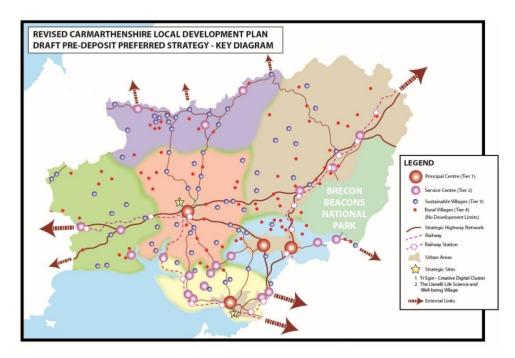
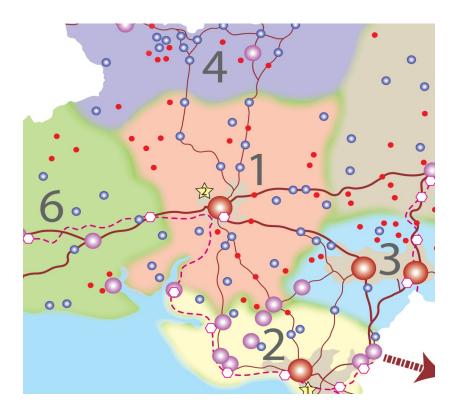


Figure 4 Draft Pre-Deposit Preferred Strategy showing the 6 cluster areas

- 6.2 Figure 4 above illustrates the clusters identified within the Deposit LDP. Carmarthenshire's area is broken up into 6 geographical clusters, each with a principle or service centre supporting other settlements. They cluster are defined below, with the remainder of this Chapter 6 acknowledging how each of the county's settlements fit into the cluster.
  - Carmarthen and its Rural Areas;
  - Llanelli and the Southern Gwendraeth Area
  - Amman and Upper Gwendraeth
  - Teifi;
  - Upper Tywi Valley
  - Western Carmarthenshire

#### Cluster 1 – Carmarthen and its Rural Areas

- 6.3 This cluster sits at the heart of both the County and the South-West Region, and is located on a series of strategic highway and rail routes centred on the historic market town of Carmarthen. As a regional centre with its associated functions, Carmarthen remains a focus for the delivery of new homes and jobs and also as a vibrant retail centre, with future opportunities likely to focus on providing a wider range and mix of development sites. Surrounding the town are a number of rural, well connected villages.
- 6.4 In terms of housing provision within the Revised LDP, this cluster looks to develop 1,646 units or 23.6% of the overall housing allocation and commitment requirement figure, set out within Policy SP3. This cluster is the second largest cluster within the settlement hierarchy to cater for new development.



Principal Centre	Carmarthen					
Service Centre	Pontyates / Meincia	au / Ponthenri				
	Ferryside					
Sustainable	Alltwalis	Idole / Pentrepo-	Llansteffan			
Villages	Brechfa	eth	Llanybri			
	Bronwydd	Llanarthne	Nantgaredig			
	Capel Dewi	Llanddarog	Peniel			
	Cwmduad	Llandyfaelog	Pontargothi			
	Cwmffrwd	Llangain	Porthyrhyd			
	Cynwyl Elfed	Llangyndeyrn	Rhydargaeau			
		Llanpumsaint				
Rural Villages	Abernant	Felingwm Uchaf	Pontantwn			
	Bancycapel	Hermon	Pontarsais			
	Blaenycoed	Llanegwad	Pont-newydd			
	Croesyceiliog	Nantycaws	Talog			
	Crwbin	Nebo	Whitemill			
	Felingwm Isaf	Penybont				

Table 6

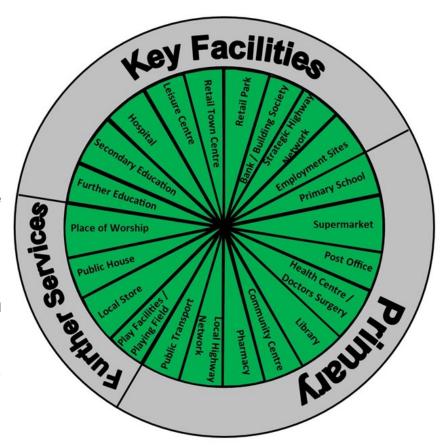
6.5 In terms of the data identified within the Local Housing Market Assessment, this cluster falls within 3 of the Affordable Housing Action Areas, and identifies a large requirement for affordable housing, predominantly within the more urban areas where the majority of the population reside.

#### **Principal Centre – Carmarthen**

- 6.6 Carmarthen is a vibrant and thriving market town, in a sustainable location at the junction of the A48 and A40, in addition, the London Fishguard rail link ensures that it functions as the strategic gateway in West Wales. As the major administrative centre for the region and Carmarthenshire, the town is both a major employer in the County and serves as a regional retail centre.
- 6.7 The sustainable nature of Carmarthen and its capacity for growth underlines the town's importance and will ensure its continued role as a regional centre for employment, retail, housing, health, and leisure provision
- 6.8 This prominent role of Carmarthen has been identified in the Wales Spatial Plan which recognises the town is pivotal in linking the three Spatial Plan areas of Swansea Bay, Pembrokeshire The Haven and Central Wales.
- 6.9 Carmarthen's role has also been reinforced in the Draft National Development Framework which identifies the town as a focus for managed growth, which reflects its important sub-regional functions.
- 6.10 As part of the Swansea Bay City Deal Carmarthen has one of the major new projects for Carmarthenshire namely Yr Egin, a creative industry project, being located adjacent to the University in Carmarthen.

#### **Character and Population**

- 6.11 The river Tywi dissects the town, with many of the low lying areas falling within the flood risk zones. To the south of the river, the land rises at Pensarn and Llangunnor. The northern part of Carmarthen slopes up gradually as the urban area extends from the town centre, which includes the older part of the town and the more densely populated areas. Many of the areas within the town centre are located within conservation areas.
- 6.12 Nant-y-Ci is also located on the western side of Carmarthen. Recent development in Nant-y-Ci consists of the re-location of the agricultural mart from the town centre and other units which specialises in the agriculture. The showground also attracts various events throughout the year. The town (excluding Abergwili & Llangunnor) has a population of 14,424 (2016 Mid-Year Population Estimates, ONS), which is approximately 8% of the total population of Carmarthenshire.
- 6.13 There are a number of smaller villages and hamlets which are situated next to the town Abergwili lies to the east, Llangunnor to the south, Llanllwch and Travellers Rest to the West, and Trevaughan to the north.



#### **Retail Provision**

- 6.14 Carmarthen is a large market town and has a longstanding and well performing retail provision and serves a wide range of communities both locally and regionally, offering a mix of national high street names with smaller local and niche retail stores. The retail and commercial provision of the town centre has been enhanced in recent years through the development of the St Catherine's Walk development which is anchored by a Debenhams store and a multi-screen cinema. The town centre is supplemented by a range of comparison and convenience stores within the Parc Pensarn Retail Park.
- 6.15 Carmarthen is defined in the revised Deposit LDP as a High Order Town Centre in relation to the retail hierarchy.

#### **Housing Growth Provision**

- 6.16 The majority of the current and proposed development in Carmarthen within the adopted LDP is focused on the western side of the town which includes the West Carmarthen site. Within the adopted LDP this area is defined as a Strategic Site, whilst within the revised LDP, it is identified as a Mixed Use site albeit its importance is not diminished in the context of Carmarthen's growth. This large area has seen 114 homes delivered in the early phases of the adopted LDP, and the completion of the new link road to link the northern end of Jobswell Road opens up land for new housing and community facilities. This area represents 59% of the overall allocations identified for Carmarthen within the adopted LDP.
- 6.17 Given the nature of the reduction in the housing growth requirement for the revised LDP, the site's entire developable area will stretch over the revised LDP and any subsequent Development Plan, culminating in the completion of almost 1,100 new homes.
- 6.18 Within the revised LDP the remaining housing growth provision within Carmarthen's area is spread throughout the town with allocations in Abergwili, Llangunnor, Pibwrlwyd, and the northern end of the town.
- 6.19 To deliver this housing need, national and local housebuilders have developments within the town.

#### **Employment Provision**

6.20 In terms of the traditional B Class employment uses Carmarthen has over 25 ha of land allocated for employment purposes in the current LDP and the town has a similar amount of land (annotated within the LDP) supporting existing employment activities. In addition to this, the town is an important large scale employer through the County Council, Glangwili Hospital, and the University of Wales Trinity St David.

#### Conclusion

6.21 Carmarthen provides an important regional and local role in terms of employment, retail, and leisure and as a result is a desirable place to live. The sustainable nature of the town along with its existing facilities and capacity to accommodate growth demonstrates the town's importance and will ensure its continued role as a regional centre for employment, retail, housing, health, and leisure provision. As such, its designation as a Principal Centre will see the majority of new development for this cluster. In designating Carmarthen as the principal centre of the cluster, it will support the surrounding settlements as the basis for their social and economic needs.

#### Service Centre - Pontyates / Meinciau / Ponthenri

6.22 A group of closely related settlements namely Pontyates, Meinciau and Ponthenri are located within the Gwendraeth Valley equidistant between Carmarthen and Llanelli and are characterised by former industrial activities centred on mining. They represent an established centre with a strong population base supported by all the services and facilities expected of such settlements. In this respect, it includes local retail provision, primary school, healthcare, pharmacy etc.

#### Character

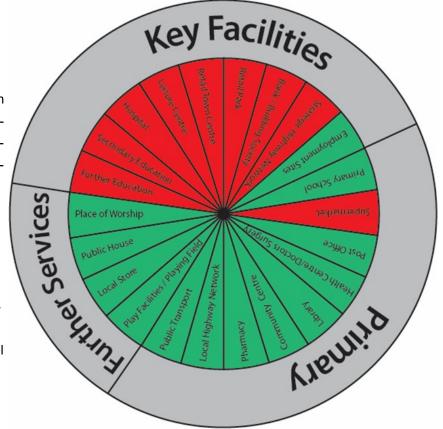
- 6.23 Pontyates and Meinciau are characterised by a linear pattern of development set against the Gwendraeth Valley, and in this case the topography of the settlement plays a key role which elongates the village over a distance of 2.5 miles. It can be argued that the southern element of the village has better links to Llanelli, however in the main the majority of the urban form is set on the northern part of the valley with better linkages to Carmarthen. The Welsh and English primary schools within Pontyates play a key role in the social fabric of this area of the Gwendraeth Valley.
- 6.24 Flood risk issues are prevalent at the base of the valley upon which the settlement is centred.
- 6.25 With respect to Ponthenri, this village is set on the old railway line which was formerly used as part of the mining activities. Part of the northern area of Ponthenri is within flood risk zones. Ponthenri has links to both Pontyates and Pontyberem, with both these settlements playing a local service centre role for local food provision and healthcare

#### **Retail Provision**

6.26 Pontyates plays a vital role in terms of retail provision with a local food store and petrol station. Which serves the needs of the local community. Large scale retail provision is provided within Carmarthen or Llanelli.

#### **Housing Provision**

- 6.27 The three settlements have only witnessed small scale housing growth, with the non-delivery of larger residential numbers possibly influenced by the close proximity of the large scale housing development at Ffos Las, Carway which has saturated the housing market. Of the 239 indicative units allocated within the current adopted LDP, 219 units remain undeveloped.
- 6.28 Within the revised LDP, the housing allocation figure has reflected upon the scale of housing within the three settlements, and has therefore been reduced dramatically, with the removal of sites from the housing allocation list, and the introduction of new sites which have the benefit of planning permissions.



6.29 National Housebuilders are not developing within this area, however small to medium sized builders have been taking sites on for development.

#### **Employment Provision**

6.30 The settlement has small scale employment opportunities, however there are no employment allocations within the villages. The settlement looks to the growth areas for the majority of their employment requirements

#### Conclusion

6.31 Its allocation as a local service centre within this cluster is an important one, given its close links to Carmarthen and Llanelli. As noted above, the level of growth within the settlements have been limited to small scale opportunities with the larger allocated sites not coming forward. The nature and the scale of development allocated to the settlements will be reviewed for the Deposit LDP.

#### **Service Centre - Ferryside**

#### Character

- 6.32 Ferryside represents a linear settlement set on the estuary of Carmarthen Bay and the River Tywi. The settlement is currently allocated as a Local Service Centre within the adopted LDP, owing to its location on the main railway line to West Wales.
- 6.33 Whilst the settlement has services and facilities to be self-sufficient, it does look to Kidwelly for employment / weekly food provision, but particularly to Carmarthen as the higher settlement within the hierarchy. In considering the settlement hierarchy and the cluster approach to the revised LDP, it is considered that Ferryside would fall within the Carmarthen cluster, given the road network is in closer proximity to Carmarthen.
- 6.34 The settlement is constrained by tidal flooding, owing to its location on the estuary, but also to topographical constraints along its eastern edge.
- 6.35 The centre of Ferryside provides a local convenience provision, whilst tourism relating stores are present within the village.

# Key Facilities tulither Services Place of Worship Public House Post Office

#### **Housing Growth Provision**

- 6.36 The settlement provides a localised provision that is being supported by small and medium sized developers.
- 6.37 Within the adopted LDP, two sites were allocated within the village; one which has been completed, and the other which is under construction as self-build plots.
- 6.38 The housing provision is supported by the outlook views over the estuary to Llansteffan.
- 6.39 Within the revised LDP, a new allocation along with the completion of the current allocation are identified to meet the housing requirement figure. The development limits have also been increased to allow small scale developments to take place.

#### **Employment Provision**

6.40 Ferryside does not have any existing employment allocations, whilst it looks to Carmarthen for the majority of its employment provision. To a lesser extent, Llanelli would also support this provision – being some 10 miles away.

#### Conclusion

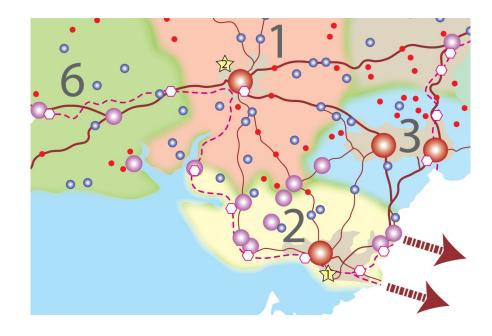
6.41 Given the above analysis, Ferryside certainly has an appropriate part to play within the settlement hierarchy. It offers a local provision for a modest population base, with public transport links to other settlement being met through train services.

#### Cluster 2 - Llanelli and the Southern Gwendraeth

- 6.42 This cluster along the Llanelli coastline retains a strong developmental focus, with its regeneration potential recognised within the Transformations Strategy and the Swansea Bay City Deal.
- 6.43 Llanelli, and its surrounding settlements are noted within the Swansea Bay-The Waterfront and Western Valleys Area of the Wales Spatial Plan. This is now reinforced within the Draft National Development Framework, which sees Llanelli as one of the main areas for regional growth and investment.
- 6.44 It is located in the south east of the County, which is predominantly urbanised in nature. It has good accessibility by road (including M4) and rail, and its close proximity to Swansea ensures its strategic importance to Carmarthenshire is reflected in its development aspirations.
- 6.45 The main population base of this south east corner of Carmarthenshire is within Llanelli, and the town and the settlements which surround the growth area support the delivery of new homes and jobs; The area is a strong contributor in terms of retail, whilst its tourism potential is noted including the Ffos Las Racecourse in Trimsaran and the Millennium Coastal Path and Pembrey Country Park along its southern coastline.
- 6.46 In noting the ongoing reputation of the traditional manufacturing sector, the area's broadening sectoral base is reflected in the contrasting employment offers at Bynea, Dafen and Delta Lakes.
- 6,47 In terms of housing provision within the Revised LDP, this cluster looks to develop 3,059 units or 43.8% of the overall housing allocation and commitment requirement figure, set out within Policy SP3. This cluster is the largest cluster within the settlement hierarchy to cater for new development.

Principle Centre	Llanelli	
Service Centre	Burry Port	Pembrey
	Fforest / Hendy	Trimsaran / Car-
	Llangennech	way
		Kidwelly
Sustainable Villages	Mynyddygarreg	Llansaint / Broad-
	Five Roads / Horeb	way
Rural Villages	Cynheidre	Four Roads

Table 7



- 6.48 In terms of the data identified within the Local Housing Market Assessment, this cluster falls within the Llanelli Affordable Housing Action Area, which identifies the most housing need within Carmarthenshire (for both market and affordable housing). This need is predominantly within the more urban areas where the majority of the population reside.
- 6.49 In terms of the smaller settlements within the cluster, their numbers are relatively small, owing to the largely urban area, however they provide small scale opportunities for development

#### **Principal Centre - Llanelli**

6.50 Llanelli is strategically located close to the M4 transport corridor as well as being on the London – Fishguard rail link. Llanelli is a significant centre on a coastal location situated in the south east of the County. Traditionally a centre for heavy industry and manufacturing, the town remains a key centre of administration and employment, whose sustainable location affirms its suitability to accommodate growth over the plan period.

6.51 In accordance with the Draft NDF Spatial Strategy, Llanelli is considered to be a primary areas for growth within the Mid and South West Region

6.52 Llanelli is playing a key role in respect of the Swansea Bay City Deal with the potential development of Wellness and Life Science Village which is a significant development for the region that offers substantial investment and spin off opportunities.

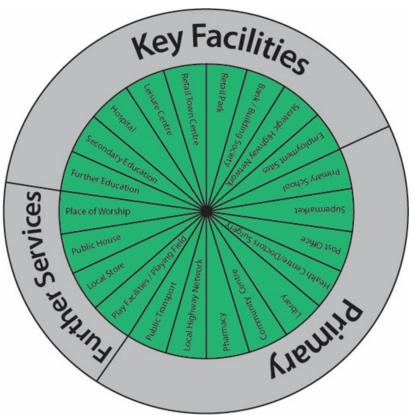
6.53 A high proportion of the county's population is centred in and around Llanelli, with the Llanelli Town Council and Llanelli Rural Council areas making up just over 20% of the County's population.

6.54 The current developmental constraints being experienced within Llanelli are subject to ongoing evidencing and investigations. The south of the town is hindered by the flood risk zone with a mixture of C1 and C2 flood zone areas.

6.55 In terms of those infrastructural considerations affecting the Llanelli area, there has been a longstanding awareness of the issues arising with regards to the area's waste and surface water regimes. The Carmarthen Bay and Estuaries European Marine Site (EMS) is part of a European-wide network of areas – the Natura 2000 series – designated under the European Union's Habitats and Birds Directives to safeguard habitats and species that are important and threatened on a European scale.

#### **Retail Provision**

6.56 Llanelli (and its town centre) has an established retail role which has in recent years been supplemented by out of town retail parks. Despite the retail offer within the out-of-town developments, the town retains a retail core containing a mix of national and local stores. The development at 'Eastgate', which includes the Odeon Cinema has seen significant regeneration to part of the town centre, whilst also broadening the town centres offer to include commercial leisure.



- 6.57 The town centre has had ongoing investments in terms of property refurbishment as part of the Vibrant and Viable Places grant. This has demonstrated notable success in regenerating areas of the town centre and in bringing properties back into effective use. A Local Development Order (LDO) for the town centre is adopted by the County Council and links into the broader regeneration objectives for the town centre.
- 6.58 The out of town retail offer at Parc Trostre and Parc Pemberton contains a mix of national comparison, bulky goods and convenience stores, including fast food takeaways and the large supermarkets of Tesco and Morrisons.

#### **Housing Growth Provision**

- 6.59 Llanelli has a successful record in delivering on its housing growth with 17 of the housing allocations within Llanelli (including Llangennech) having been completed. It is however also recognised that a number of larger allocations have not been developed in the Llanelli area, particularly around the eastern gateway. Whilst these sites contribute greatly towards the overall housing figure for Llanelli, a number of these sites have valid planning permissions.
- 6.60 Within the revised LDP, Llanelli will continue to provide the largest scale of development within the County. National, regional and local housebuilders have developments within the town and surrounding communities which provides a mix of house types.

#### **Employment Provision**

- 6.61 Llanelli offers a wide range of employment opportunities including manufacturing, service and retail sector employment. Llanelli supports the labour force within the area, and its position on the M4 sees commuting out of the County towards Swansea and further afield.
- 6.62 In terms of traditional B Use Class employment land, over 32 ha of land is allocated for such purposes within the current LDP. Coupled with this is the extensive amount of existing employment land that lies within Llanelli, amounting to over 216 ha (including Llangennech), which continues to serve an important purpose through the turnover or change of use of existing businesses and the re-development of former or redundant sites.
- 6.63 More recently the Swansea Bay City Deal has indicated that one of three new projects for Carmarthenshire a Wellness and Life Science Village is coming to the Strategic Site at Delta Lakes in Llanelli.

#### Conclusion

- 6.64 The sustainable nature of Llanelli and its capacity for growth underlines the town's importance and will ensure its continued role as a regional centre for employment, retail, housing, health, and leisure provision. As such, its designation as a Principal Centre will see the majority of new development for this cluster. In designating Llanelli as the principal centre of the cluster, it will support the surrounding settlements for their social and economic needs.
- 6.65 It is recognised that this growth should be planned in a manner which reflects and acknowledges some of the present challenges, not least those relating to flood risk and the environmental constraints.
- 6.66 Future opportunities include the regeneration of the town centre and coastal area will boost and drive socio-economic improvements. It will also enhance the accessibility to homes, services and employment across the South East of Carmarthenshire and beyond.

#### **Service Centre - Burry Port and Pembrey**

#### Character

6.67 Burry Port and Pembrey represent a large population centre within the context of existing service centres within Carmarthenshire as a whole. They are located at an important coastal location and exhibit a strong service offer, albeit clearly below that of the Principal Centres. Burry Port and Pembrey provide an opportunity for growth, particularly when taken with its close proximity to Llanelli, with much of the development to be focused around Burry Port Harbour which has in part been regenerated with a tourism/recreation offer with links to the Millennium Coastal Park and Pembrey Country Park. The area has an outstanding natural environment and reference is made to the fact that the Carmarthen Bay and Estuaries European Marine Site is in close proximity.

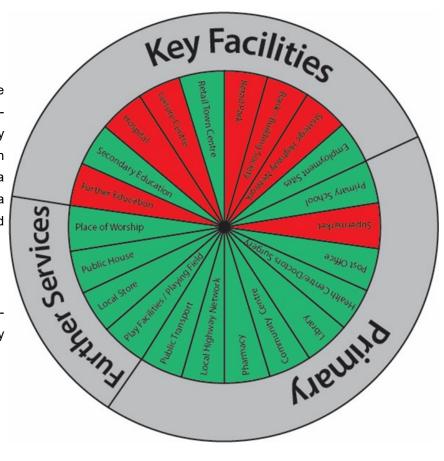
#### **Retail Provision**

6.68 The town centre boundary for Burry Port provides a local retail offer incorporating a mix of convenience and comparison retailers. Centred on Station Road, the town centre boundary is dissected by the railway line.

6.69 Within Pembrey, the village provides a local store, and a number of car dealerships.

#### **Housing Growth Provision**

- 6.70 The settlements perform an important role in the area in both supporting and complementing Llanelli, with distribution reflective of the recognition that the focus of growth is within the neighbouring centre.
- 6.71 The 2019 JHLAS indicates that of the 413 units allocated within the adopted LDP some 262 have not been developed.
- 6.72 Burry Port is seeing a large increase in Housing Associations, including the council's own housing section developing affordable housing to meet the provision within the area.
- 6.73 Within the revised LDP, many of the sites which were defined previously as windfall sites are being brought into the housing allocation and commitments element of the housing supply components. These sites will support the large scale regeneration opportunity in the harbour area.
- 6.74 Within Pembrey there are a mix of national housebuilders and local building firms that are interested in development within the village.



#### **Employment Provision**

6.75 In terms of the traditional B Class employment uses, Dyfatty Industrial Park (over 3 ha in size) supports the area with regard to new employment provision within the current adopted LDP. Coupled with this is the extensive amount of existing employment land that lies within the town, amounting to nearly 11 ha, which continues to serve an important purpose from an employment standpoint

#### Conclusion

6.76 Given the above analysis, Burry Port and Pembrey are self-sufficient settlements with all the services and facilities appropriate for its scale. In this sense, it plays a vital service centre role within the settlement hierarchy, whilst it looks to Llanelli for larger scale opportunities

#### **Service Centre - Hendy / Fforest**

#### Character

6.77 Hendy's and Fforest's position with the settlement framework reflects a role and function that is largely supportive of Llanelli and derived from its location on the junction of the M4. This provides an opportunity to accommodate a level of growth akin to a settlement which is located within the primarily urbanised south east of the County.

6.78 Hendy is categorised as part of Llanelli in the Wales Spatial Plan and whilst the level of growth distributed to the village in the adopted LDP (Residential – 219 dwellings) is testimony to its location adjacent to the M4, its function at a County level, and its supporting role to Llanelli itself. It exhibits the character of a Service Centre in that it provides an important localised role but looks to nearby Llanelli, Pontarddulais and Swansea for higher level provisions.

#### **Retail Provision**

6.79 Whilst Hendy offers a local store and small shop provision such as the chemist, the Tesco's store in the town centre, and other retail provisions in Pontarddulais offer retail opportunities. Hendy also looks to Llanelli and Trostre for larger national retail stores and bulky goods provision

#### **Housing Growth Provision**

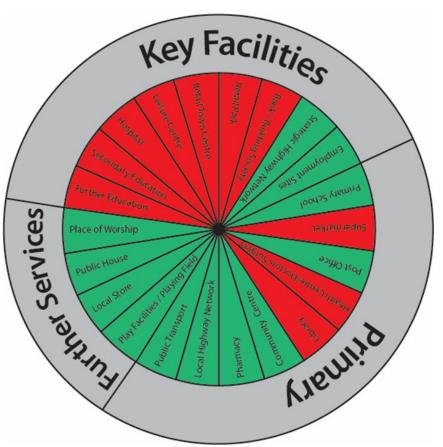
6.80 The settlement has performed reasonably well from a housing delivery point of view where the housing market is buoyant with national house builders present and interest identified on the majority of the allocated sites.

6.81 With Hendy and Fforest's location adjacent to the border with Pontarddulais, the City and Council of Swansea has identified large scale housing development for Pontarddulais and cross border considerations on housing numbers is considered as part of the Revised LDP.

#### **Employment Provision**

6.82 Hendy does not have any specific land allocated for proposed employment purposes in the current adopted LDP, however the settlement does possess a 4 ha industrial estate which provides units for a number of small businesses, thereby serving an important local service provision.

6.83 Furthermore, Hendy benefits from its strategic location next to the M4 and from its close proximity to the services and amenities provided by Llanelli.



#### Conclusion

- 6.84 Given the above analysis, Hendy and Fforest are self-sufficient villages with all the services and facilities appropriate for its scale being within close proximity.
- 6.85 Hendy and Fforest's housing growth within the Revised LDP is represented by five allocations with a combined indicative provision of 119 dwellings. A reduction in the housing numbers reflects its location to Pontarddulais and the implication of its growth.

#### **Service Centre - Llangennech**

#### Character

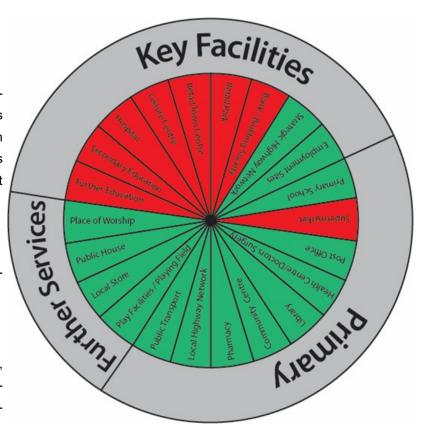
6.86 Llangennech's position with the settlement framework reflects a role and function that is largely supportive of Llanelli and derived from its location on the junction of the M4. It should be noted that the settlement is detached from, but well related to Llanelli. This provides an opportunity to accommodate a level of growth akin to a settlement which is located within the primarily urbanised south east of the County. Llangennech is categorised as part of Llanelli in the Wales Spatial Plan. It exhibits the character of a Service Centre in that it provides an important localised role but looks to nearby Llanelli and Swansea for higher level provisions.

#### **Retail Provision**

6.87 Llangennech offers local food store provisions which caters for the need of the settlement. It does however look to Llanelli for larger comparison, convenience and bulky goods.

#### **Housing Growth Provision**

6.88 Housing development opportunities within Llangennech have been limited to small scale development, however the large allocations within Bryn (falls within the Llangennech Community Council ward) has performed reasonably well from a housing delivery point of view where the housing market is buoyant with national house builders currently on site.



6.89 Within the revised LDP, many of Llangennech's housing allocation are taking forward whilst works to upgrade the waste water treatment works are completed.

#### **Employment Provision**

6.90 Llangennech does not have any specific land allocated for proposed employment purposes in the current adopted LDP, however the settlement does possess two existing industrial areas, including the extensive estate at Trosserch Road (over 20 ha) which contains a sizeable number of businesses, thereby serving an important service provision in terms of employment.

6.91 Furthermore, Llangennech benefits from its strategic location next to the M4 and from its close proximity to the services and amenities provided by Llanelli.

#### Conclusion

6.92 Given the above analysis, Llangennech is a self-sufficient village with all the services and facilities appropriate for its scale being within close proximity. In this sense, it plays a vital service centre role within the settlement hierarchy. Its position on the M4 corridor makes it an attractive settlement for commuters.

6.93 It is anticipated that Llangennech's development potential will be realised within the revised LDP.

#### **Service Centre - Trimsaran / Carway**

#### Character

6.94 Trimsaran is recognised as a grouped key settlement in the Swansea Bay: Waterfront and Western Valleys Wales Spatial Plan Area Strategy. It is located within the lower Gwendraeth Valley in relatively close proximity to Llanelli, Kidwelly and Burry Port, and is characterised by former industrial activities centred on mining. It represents an established centre with a strong population base supported by all the services and facilities expected of such a settlement. These include education provisions, a leisure centre, pharmacy and a local post office, amongst others.

6.95 The settlement plays an important role as a key welsh speaking area within the Gwendraeth Valley linguistic heartlands.

6.96 In relation to Carway, it has changed considerably within the last 15 years with the regeneration of the Ffos Las open cast to a racecourse being prominent. This is a nationally recognised racecourse which has doubled up as an events and hospitality venue hosting internationally known musicians and groups. This sees a huge influx of people at various times throughout the year.

6.97 In order to support Ffos Las, a Persimmon development of potentially 480 homes, phased over a long period has seen a significant increase within the local population, and fundamentally changed the village from a sustainable community within the adopted LDP into a service centre as considered within the Revised LDP.

Key Facilities uther Services Place of Worship Public House POST OFFICE

6.98 Given the linkages between Carway and Trimsaran, and the impacts of the housing market on each settlement, it has been considered prudent to combine these two villages as one service centre within the Revised LDP.

#### **Retail Provision**

6.99 The settlements have a local store for convenience goods, with Kidwelly and Llanelli being within proximity for the residents' larger retail requirements. Carmarthen would also be a destination for retail provisions

#### **Housing Growth Provision**

6.100 Its position as a service centre within the revised LDP is centred on its scale, and its location in support of Llanelli and the wider local community.

6.101 There has been limited growth within Trimsaran, and this is reflected in the changes within the Revised LDP which has seen the majority of the adopted LDP's allocations being de-allocated. The Ffos Las Development in Carway, takes the majority of the settlements' allocation with 233 dwellings out of the 283 dwellings allocated in the Plan.

6.102 There are also sufficient small scale development opportunities within Trimsaran and Carway that would be picked up by medium sized developers and local companies.

#### **Employment Provision**

6.103 The settlements have small scale employment opportunities, however there are no proposed employment allocations within the villages.

#### Conclusion

6.104 The nature, the distribution, and the scale of development allocated to the settlements is consistent with other similarly scales service centres within the Revised LDP. Whilst large scale provision is distributed to only two allocations within the villages, there are sufficient small scale opportunities.

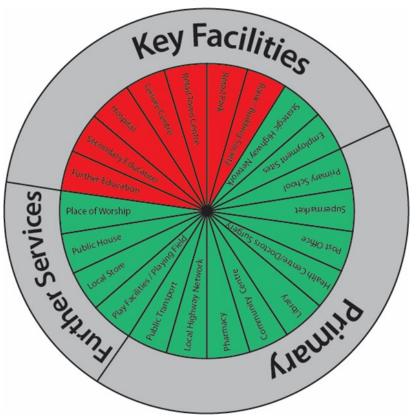
### **Service Centre - Kidwelly**

### Character

6.105 Kidwelly is identified as an important service centre role in the urbanised south east of Carmarthenshire, and at the southern gateway to the Gwendraeth Valley. It is situated in close proximity to the Waterfront masterplan area within the Wales Spatial Plan and is recognised as a grouped key settlement in the Swansea Bay: Waterfront and Western Valleys Wales Spatial Plan.

6.106 Kidwelly is equidistant from Llanelli and Carmarthen along the A484, and is a popular place for growth, with a strong population base. It is located on the sustainable transport corridor on the main Fishguard - London Railway line with a station located within a 5 minute walk of the town centre.

6.107 Kidwelly has local provision of community facilities, including primary school, healthcare, take-aways and public houses etc. Tourism plays an important role within the town, with the castle being prominent in the centre, and its walls creating a medieval character within the conservation areas. The town is also close to the Pembrey Country Park and its tourism opportunities, whilst Carmarthen Bay Caravan Park is located a few miles away.



### **Retail Provision**

6.108 The settlement exhibits a local retail provision which includes a local food store and other local retailers.

### **Housing Growth Provision**

6.109 The adopted LDP recognises Kidwelly's importance as a service centre, and this is reflected in the number of housing allocations within the town. In total, Kidwelly has 10 housing allocations, which vary in scale from 6 units up to 95 units, whilst there are opportunities for small scale development. The adopted LDP has an allocation figure of 301 units.

6.110 Within the revised LDP, the housing allocation figure has reflected upon the scale of housing development within Kidwelly, and has therefore been reduced dramatically, with the removal of sites from the housing allocation list, and the introduction of new sites which have the benefit of planning permissions. The housing allocation figure has been reduced to 133 units.

6.111 Notable factors in developing an understanding of the settlement's growth capacity include flood risk and the settlement's built historic heritage.

### **Employment Provision**

6.112 Whilst the settlement has no proposed employment allocations, the settlement offers varied employment opportunities included in tourism, the pet food industry, and car dealerships

### Conclusion

6.113 Kidwelly is a self-sufficient town with all the services and facilities appropriate for its scale. Given its location, equidistant between Llanelli and Carmarthen, the settlements could fall into either cluster. For the purposes of acknowledging the distribution of housing supply, and not to overcomplicate the detail within the housing supply figure, Kidwelly will fall within Cluster 2.

6.114 Consideration is given to its role in supporting other villages in proximity to it, including Mynyddygarreg, Llansaint, and Ferryside, amongst others.

### Cluster 3 – Amman and Upper Gwendraeth

6.115 Whilst predominantly urban and post-industrial in nature, this character area's diversity is defined by a series of inter related settlements. The delivery of new homes and jobs has been focused upon the A48 corridor, with Cross Hands and nearby settlements a key focus. Ammanford plays an important service centre role, providing localised retail, employment, education and leisure facilities.

6.116 The post-industrial Amman and Gwendraeth Valleys (upper) are seen as key linguistic heartlands and are key components in defining the sense of place and cultural identity. These Valley settlements play a localised service centre function rather than being a focus for new development.

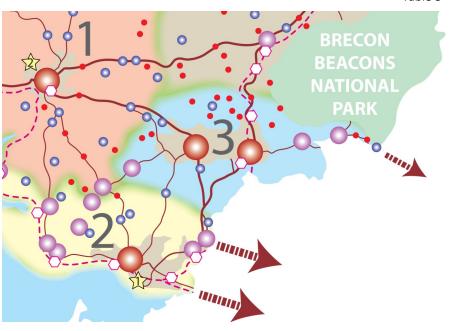
6.117 The top three tiers of the Cluster are supported by a number of small rural settlements, all of which provide an important contribution for small scale development.

6.118 In terms of the data identified within the Local Housing Market Assessment, this cluster falls within the Ammanford and Amman Valley Affordable Housing Action Area, which identifies as the second largest cluster for housing need within Carmarthenshire (for both market and affordable housing). This need is predominantly within the more urban areas where the majority of the population reside.

6.119 The area's natural environment also contributes to its character, with the Caeau Mynydd Mawr project an integral component in mediating and balancing conflicting demands.

Principle Centre	Ammanford / Cross	Hands		
Service Centre	Brynamman Glanamman / Garna	ant	Pontyber	em / Bancffosfelen
Sustainable Villages	Carmel Cwmgwili		Foelgaste Ystradow	
Rural Villages	Capel Seion Cefnbrynbrain Derwydd Drefach (Llandyfan)	Heol Ddu Maesybont Milo Mynyddcerr Pantyllyn	ig	Pentregwenlais Rhosamman Stag and Pheasant Temple Bar

Table 8



### **Principal Centre - Ammanford / Cross Hands**

6.120 Ammanford and Cross Hands form part of a group of inter connected and related communities/ settlements. These are considered to perform a key role as the main centres in a series of linked settlements that comprise the identified Principal Centre. The other settlements which also make up the Principal Centre are:

**Betws** 

Tycroes

Capel Hendre

Saron

Llandybie

Blaenau / Caerbryn

Penygroes

Castell y Rhingyll

Gorslas

Cefneithin

Drefach, and

Tumble

Key Facilities 100425 Freming Further Education uther Services Znbermarket Place of Worship Public House Post Office

6.121 Each of these settlements make a contribution towards delivering the Principal Centre's growth and cumulatively they provide a major centre for both housing and employment facilities for the County.

The Principal Centre's position on the M4/A48 corridor and at the hub of the Amman and Gwendraeth Valleys reinforces its importance and the strategic role which it plays within the County and region. Ammanford and Llandybie are located on the Heart of Wales line, with potential connections to the rail wider network.

6.122 The prominent role of the Ammanford / Cross Hands area is recognised through The Council's Transformation Strategy and reinforced in the Wales Spatial Plan which recognises its key role within the Swansea Bay-The Waterfront and Western Valleys Area.

### Character

6.123 Traditionally a centre of heavy industry, the area offers scope for regeneration, both of the town centres, and also the surrounding communities. Cross Hands has grown substantially as a centre for retail and employment in recent years, and its importance is emphasised by its proposed designation as a strategic zone.

6.124 Cross Hands has seen significant investment in its infrastructure in recent years, especially though the delivery of phase 1 of the Cross Hands Economic Link Road and the work which is currently underway to deliver the next phases of this road. The road, once completed, will provide a direct route to facilitate the ongoing delivery of the Cross Hands East Strategic Employment Site.

6.125 In addition, a significant development to the west of the A48 has seen a mix of new retail in addition to the delivery of 220 dwellings.

### **Retail Provision**

- 6.126 Ammanford is notably smaller than the retail centres of Carmarthen and Llanelli but nonetheless fulfils an important retail function within the locational context. This is supplemented by the retail park offer centred on Cross Hands.
- 6.127 Ammanford provides a strong mix of comparison and convenience retail offer through its traditional town centre and a number of supermarkets. As well as being a retail centre, Ammanford also plays a role as a commercial centre with a mix of high street businesses and services located there. It also has a theatre, a large leisure centre and a number of bars, restaurants and cafés.
- 6.128 Cross Hands also provides a strong mix of both comparison and convenience retail offer. Cross Hands Retail Park, and the more recently developed Cross Hands West Park, provide larger retail warehouses, whilst Cross Hands square and the nearby units located predominantly along Llandeilo Road offer a healthy mix of smaller units. Cross Hands also has some facilities centred on the A48 roundabout, such as fast-food restaurants, a petrol station and motel, which offer services directly linked to their strategic location on the main highway route across the County. A number of the other settlements which form part of the Ammanford / Cross Hands Principal Centre also have small-scale convenience retail provision as well as other facilities such as public houses.

### **Housing Growth Provision**

- 6.129 The development of housing across the area has been mixed with Cross Hands typically proving more attractive in market terms than Ammanford. This may be reflective of its spatial benefits and proximity and accessibility to the M4 / A48 but equally may be reflective of the nature and scale of sites on offer. The varied nature of this Principal Centre lends its self to a diverse mix of sites reflecting the scale of a particular settlement and its propensity to deliver.
- 6.130 Within the Revised LDP, Tier 1 within this cluster is seeking to develop a significantly lower number of dwellings than what was identified in the adopted LDP with 1,080 dwellings being taken forward on a mixture of sites.

### **Employment Provision**

- 6.131 Ammanford/Cross Hands offers a wide range of employment opportunities including manufacturing, service and retail sector employment.
- 6.132 In terms of traditional B Use Class employment land, whilst no proposed employment sites have been allocated in Ammanford, over 37 ha of land in Cross Hands and Capel Hendre is provided in the current adopted LDP. Coupled with this is the extensive amount of existing employment land that lies within the whole growth area, amounting to over 85 ha. This continues to serve an important purpose through job provision and the continued turnover or change of use of existing businesses and the potential re-development of former or redundant sites and buildings.
- 6.133 It is anticipated that the Swansea Bay City Deal will transform the economic landscape of the growth area, boost the local economy, and generate many new jobs over the next 15 years.
- 6.134 In consideration of the above, the Revised LDP seeks to allocate 35.48ha of employment land.

### Conclusion

- 6.135 As noted above, Cross Hands is an area which is drawing significant interest and inward investment. It also plays a significant role in providing employment opportunities for the County as a whole and also provide the opportunities for significant growth within the Revised LDP. Its location provides it with excellent access to the highway network across the County and beyond.
- 6.136 Ammanford has an ongoing role as the main centre or hub for the Amman and Gwendraeth Valley communities, and this is reflected in the Revised LDP

### **Service Centre - Brynamman**

### Character

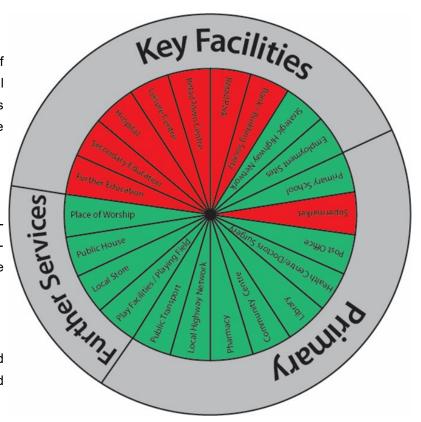
6.137 Located in the upper Amman Valley, Brynamman performs an important role within the context of an area which is typified by a range of post-industrial settlements. The settlement offers small scale local retail service provision in the form of local shops such as a general store, pharmacist, post office etc. as well as a range of community facilities including health care and a primary school. Its position within the upper Amman Valley places it on a strategic transport corridor with good local links and beyond.

### **Retail Provision**

6.138 The settlement supports and compliments Ammanford, Glanamman and Garnant whilst also connecting across the border to a number of similar characterised valley communities within Neath Port Talbot County Borough. The settlement also exhibits notable existing employment/industrial sites. The small industrial estate at Cwmgarw Road has a mix of retail and traditional employment uses.

### **Housing Growth Provision**

6.139 In recent years only small scale housing development has taken place within the settlement and none of the LDP allocations have come forward. All of the 107 dwellings allocated in the current adopted LDP remain to be developed.



6.140 As the level of growth within the settlement has been limited to smaller scale development, the Revised LDP reflects this by de-allocating a number of the allocations. This has seen the housing allocation figure reduce to 14 dwellings, with development limits being extended to allow appropriate small scale housing.

### **Employment Provision**

6.141 Whilst no new proposed employment sites have been allocated, the settlement exhibits two notable existing employment/industrial sites amounting to over 5 hectares in size which supports its role as a service centre.

- 6.142 Brynamman provides an opportunity for growth which is reflective of its position and the relative service role within the valley communities it occupies. The settlement also provides a role in supporting Ammanford's status as a growth area and has a strong cross border role. The settlement also exhibits small scale employment sites.
- 6.143 The settlement lies within a traditional welsh speaking area and contributes towards the wider linguistic considerations of the Amman Valley.
- 6.144 Whilst the settlement exhibits all the potential functions necessary to support potential growth, it does not have a track record of delivering at a notable level, and this is reflected within the allocated numbers within the Revised LDP.

### **Service Centre - Glanamman / Garnant**

### Character

6.145 Located in the Amman Valley, Glanamman/Garnant performs an important role within the context of its location and scale, and typifies many similar post-industrial valley settlements. The settlements support and compliment Ammanford whilst also connecting across the border to a number of similar characterised valley communities - as well as a range of community facilities including health care, including a local hospital, and a primary school.

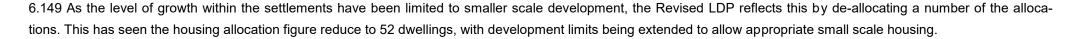
6.146 The settlement contributes to a wider Amman Valley linguistic considerations within a traditional welsh speaking area.

### **Retail Provision**

6.147 The settlements offer local retail service provision in the form of local shops such as; general store, pharmacist, post office etc (spread across the area with no identifiable core)

### **Housing Growth Provision**

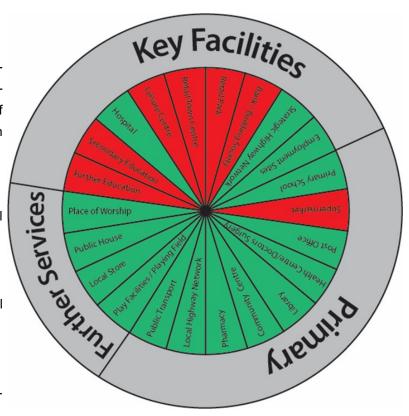
6.148 With a number of notable exceptions, the recent years have seen limited levels of housing delivery with a large number of the allocated number of the LDP provision not coming forward.



6.150 Predominantly, development is undertaken by local house builders.

### **Employment Provision**

6.151 The settlement exhibits 6 notable existing employment/industrial sites, amounting to over 9 hectares in overall size, which continue to perform an important function in terms of employment provision. Glanamman has one new proposed employment allocation in the current adopted LDP.



6.152 The settlement	provides a role in sur	oporting Ammanford's status a	as a growth area and has a stro	na cross border role.
0.102 1110 000001110110	provided a role in eap	sporting / timilatinora o otatao t	ao a growar aroa arra mao a oa c	ing creec berger reici.

6.153 As noted above the level of growth within the settlements have been limited with typically those of a smaller scale most likely to come forward as opposed to the larger allocated sites.

### **Service Centre - Pontyberem / Bancffosfelen**

### Character

6.154 Classified as a settlement within the hierarchy this represents the broadly joined settlements of Pontyberem and Bancffosfelen. The settlement is located within the Gwendraeth Valley - roughly equidistant between Ammanford/Cross Hands, Carmarthen and Llanelli. It is characterised by former industrial activities centred on mining and represents an established centre with a strong population base supported by all the services and facilities expected of such a settlement.

6.155 The settlement is a typical post-industrial Gwendraeth valley village in terms of social, economic and topographical considerations. The settlement plays an important role as a key welsh speaking area within the Gwendraeth Valley linguistic heartlands. It represents the key service settlement for a number of surrounding villages and rural communities.

### **Retail Provision**

6.156 The settlement whilst well served through a local food store and small retail provision is also able to look to those nearby settlements for certain provisions.

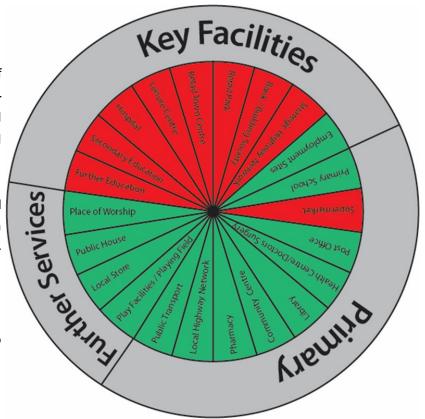
### **Housing Growth Provision**

6.157 Whilst the distribution of growth within the current adopted LDP is reflective of its role and function as a local service centre, the settlement has seen the limited delivery of housing.

6.158 As the level of growth within the settlement has been limited to smaller scale development, the Revised LDP reflects this by de-allocating a number of the allocations. This has seen the housing allocation figure reduce from 140 in the adopted LDP to 74 dwellings, with development limits being extended to allow appropriate small scale housing.

### **Employment Growth Provision**

6.159 The settlement has small scale employment opportunities, however there are no proposed employment allocations within the village. The settlement looks to the growth areas for the majority of their employment requirements.



6.160 Pontyberem plays a vital role for small outlying settlements, and whilst it has all the services and facilities required for a village of its scale and population base, the level of growth within the settlements have been limited to largely small scale opportunities, with the larger allocated sites not coming forward for development. The nature and scale of development allocated to the settlement will be reviewed with the supporting role of surrounding communities also a consideration in future distribution.

### Cluster 4 - Teifi

6.161 Given the area's predominately rural character and lesser population base, this cluster's classification is set at Tier 2- Service Centre and below.

6.162 Newcastle Emlyn performs the key service centre role for the area (particularly in terms of education, employment and localised retail) as opposed to being a focus for new development. The close relationship of the area to those communities in Ceredigion is noted, as is the role of settlements such as Llandysul, Lampeter and Cardigan play to the communities in this area. This relationship is recognised in various policy documents – notably the Wales Spatial Plan.

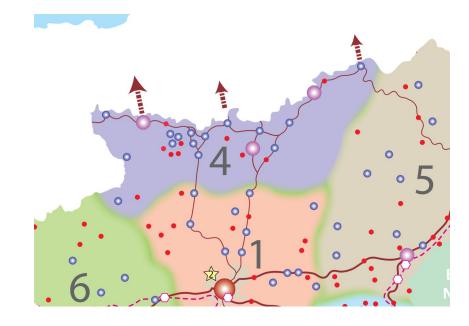
6.163 Consideration needs to be given to the area's spatial position, developmental constraints and housing needs, in clarifying the future role that the area will play in accommodating growth. Many of the settlements within this cluster look to Carmarthen as the principal centre for retail, administrative, health, and job opportunities outside of agriculture.

6.164 In terms of the data identified within the Local Housing Market Assessment, this cluster falls within the Carmarthenshire and Rural Towns Affordable Housing Action Area. Whilst the largest geographically, it has the lowest market and affordable housing need within the county. This reflects the areas with the least population within Carmarthenshire.

6.165 The Rural Housing Needs study, provides information on the affordable housing need within the rural areas, which supports the requirement for 2 and 3 bed starter homes. It is noted that out migration in the younger age cohorts is more prevalent that those coming into the area.

Principle Centre	N/A		
Service Centre	Llanybydder Newcastle Emlyn Pencader		
Sustainable Vil- lages	Capel Iwan Cenarth Cwmann Drefach / Felindre	Llanfihangel ar arth Llangeler Llanllwni New Inn	Pentrecwrt Pontyweli Saron / Rhos Trelech Waungilwen
Rural Villages	Bancyffordd Bryn Iwan Cwmhiraeth Cwmpengraig	Dolgran Drefelin Gwyddgrug	Penboyr Pencarreg Pentrecagal

Table 9



### **Service Centre - Newcastle Emlyn**

### Character

6.166 Newcastle Emlyn is an important historic market town which straddles the County boundary with Ceredigion in the north-western corner of the County. The River Teifi is the County boundary, with the town centre lying on the Carmarthenshire side. On the Ceredigion side of the river is the settlement of Adpar which has very close links to the town, and has in recent years, accommodated part of the town's housing growth.

6.167 The town has a number of constraints - topographical, geological, flooding and built historic, all of which are factors in the level of appropriate growth within the settlement

### **Retail Provision**

6.168 The town centre provides an important retail and service role for the surrounding rural settlements, which is recognised by the placement of the town within Tier 2 of the settlement hierarchy. The retail provision of the town is a mix of comparison and convenience stores, with the town centre shops being predominately independent and local, and complemented by some national representation. Much of the town centre and surrounding area is located within a conservation area with the castle being a prominent landmark.

## Key Facilities 100425 Fremind tulther Services Place of Worship SOST OFFICE

### **Housing Growth Provision**

6.169 The settlement has over recent years witnessed a relatively slow delivery rate in terms of new housing provision. This is demonstrated by the fact that 82 of 89 dwellings have not been delivered from the allocated sites within the existing adopted LDP.

6.170 For the revised LDP, the housing allocation figure has been reduced to 51 dwellings.

### **Employment Provision**

6.171 The settlement has an established employment provision with industrial estates and a Creamery. Previous development plans have recognised the town as offering development opportunities that cater for the business needs in the area.

### Conclusion

- 6.172 Serving the rural settlements within the wider area, Newcastle Emlyn is an important rural market town with an established town centre.
- 6.173 The level of residential growth within the settlement has been limited to small scale opportunities, with the larger allocated sites not coming forward for various reasons.

### **Service Centre - Llanybydder**

### Character

6.174 Located in the Teifi Valley, Llanybydder is a rural market town at a cross border location with Ceredigion. The town is recognised as a key settlement in the Wales Spatial Plan (Central Wales Area).

6.175 Llanybydder plays a key role for the surrounding settlements of Pencarreg and Llanllwni (located within SC22), and Highmead and Alltyblacca in Ceredigion. The Ceredigion LDP identifies Llanybydder as a Rural Service Centre. The Revised LDP considers cross border implications and notes its relationship with Lampeter, since many of Lampeter's services support Llanybydder's residents.

### **Retail Provision**

6.176 The town has a range of local retail stores and services, including solicitors, a farmers' cooperative and car sales garage, the number of which are generally above those within comparable centres. The agricultural mart is an important facility in the town where auctions are held often. Llanybydder also has primary school, healthcare, and a community centre.

## Key Facilities tulither Services **2nbermarket** Place of Worship

### **Housing Growth Provision**

6.177 In distribution terms, its role and position within the hierarchy (whilst supported by the services available and its role in terms of its surrounding communities) is balanced against the scale or size of the settlement which reflects its rural character and location. Llanybydder has seen its level of growth limited to small scale opportunities with the bulk of sites not coming forward.

6.178 Within the LDP, Llanybydder total housing provision stood at 98 dwellings. This has been reduced within the Revised LDP, with 63 dwellings allocated, which includes a new residential allocation.

### **Employment Provision**

6.179 In addition to the agricultural employment and industrial estates in the area, Dunbia is a key employer. The abattoir is located on the outskirts of the town and provides a large number of jobs in the town and surrounding area.

6.180 Llanybydder plays an important local role for the surrounding rural area, particularly for the agricultural community.

6.181 The level of residential growth within the settlement has been limited to small scale opportunities, with the larger allocated sites not coming forward for various reasons. The Revised LDP seeks to acknowledge the lack of development, and provide sites which are deliverable

### **Service Centres - Pencader**

### Character

6.182 Pencader has previously been allocated as a Sustainable Community within the adopted LDP, however it has been identified as a Service Centre within the Revised LDP. It forms one of the larger villages within this part of Carmarthenshire and supports, and links to many of the surrounding rural villages.

6.183 The village has a number of local stores and a primary school. It is located on the B4459, close to its junction on the A485, and therefore it is located on a strategic highway to link the northern parts of Carmarthenshire with Carmarthen itself.

### **Housing Growth Provision**

6.184 In distribution terms, its role and position within the hierarchy is balanced against the scale or size of the settlement which reflects its rural character and location. Pencader's housing growth has been relatively slow in recent years. The village has three allocated sites, one of which is nearing completion.

6.185 For the revised LDP, proposed growth is comparable to that allocated previously, however regard has been given to the allocation of new sites, with the presumption of promoting the delivery of new housing

# Key Facilities cultinet Services Place of Worship

### **Employment Provision**

6.186 A number of existing employment sites are located within the village which accommodates a range of local businesses. However there are no employment allocations within the village. The settlement looks to the larger settlement within the vicinity for the majority of their employment requirements.

### Conclusion

6.187 Pencader operates as a hub for the surrounding areas, and this is reflected in the proposed growth for the settlement.

### Cluster 5 – Upper Tywi Valley

6.188 Given the area's predominately rural character and lower population density, this cluster's classification is set at Tier 2- Service Centre and below.

6.189 Llandeilo, Llandovery and Llangadog perform the key service centre roles within this cluster, and supports the social, employment, education and localised retail offer for the smaller settlements. The area is well connected to the wider transport network via the A40, A476 and Heart of Wales Railway.

6.190 Consideration as to the area's spatial position, developmental constraints (e.g. flood risk and landscape quality), and housing need may assist in understanding and guiding any future role that the area could play in development terms. The area's attractive setting is shaped and influenced by the river valley, as reflected within the designation of the Tywi Valley Special Landscape Area.

6.191 Within a Carmarthenshire context, many of these settlements look to Carmarthen or Ammanford / Cross Hands as the major centres for larger retail and employment offers.

6.192 In terms of the data identified within the Local Housing Market Assessment, the majority of this cluster falls within the Carmarthenshire and Rural Towns Affordable Housing Action Area. Whilst the largest geographically, it has the lowest market and affordable housing need within the county. This reflects the areas with the least population within Carmarthenshire.

6.193 The Rural Housing Needs study, provides information on the affordable housing need within the rural areas, which supports the requirement for 2 and 3 bed starter homes. It is noted that out-migration in the younger age cohorts is more prevalent than those coming into the area.

Duinciale Contro							
Principle Centre	N/A						
Service Centre	Llandeilo	Llangadog					
	Llandovery						
	Liandovery						
Sustainable Vil-	Abergorlech	Cwrt Henri	Llanwrda				
lages	Caio	Ffarmers	Salem				
900	Cwmdu	Llanfynydd	Talley				
	Cwmifor	Llansawel	·				
Rural Villages	Ashfield Row	Dryslwyn	Penybanc				
	Bethlehem	Ffaldybrenin	Porthyrhyd				
			, ,				
	Broad Oak	Felindre	Pumsaint				
	Capel Isaac	(Dryslwyn)	Rhandirmwyn				
	Cilycwm	Felindre	Rhydcymerau				
	Crugybar	(Llangadog)	Siloh				
	Cwm-du	Golden Grove	Trapp				
	Cynghordy	Llangathen	Waunystrad Meurig				
		Llansadwrn					
		Manordeilo					

Table 10



### **Service Centre - Llandovery**

### Character

6.194 Llandovery is an important historic market town on a sustainable transport corridor, and is an established service centre which plays an important role to outlying settlements.

6.195 The chart below shows the plethora of Key Services and Facilities that Llandovery possesses.

6.196 The potential for the settlement to accommodate an appropriate level of growth is recognised but must be balanced against the impact of the flood risk constraints exhibited in and around the settlement, as well as its high quality historic environment and archaeological heritage.

### **Retail Provision**

6.197 The settlement has historically performed an important retail role serving a wider community. Focused around an historic town centre this market town incorporates predominately independent and local retailers with limited national chain representation.

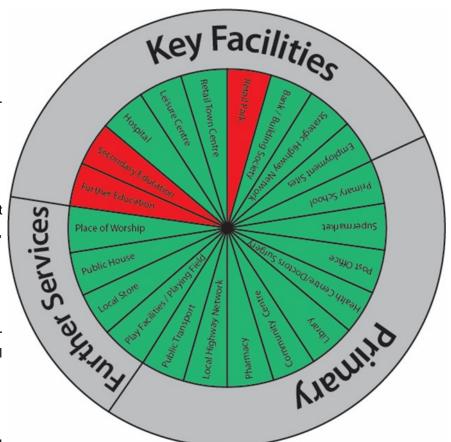
### **Housing Growth Provision**

6.198 In recent years only small scale housing development has taken place within the settlement and none of the LDP allocations have come forward.

6.199 The Revised LDP seeks to reflect the issue of non-delivery by de-allocating a number of the allocations. This has seen the housing allocation figure reduce from 111 in the adopted LDP to 20 dwellings, with development limits being extended to allow appropriate small scale housing.

### **Employment Provision**

6.200 Whilst the town has no new employment allocations in the current adopted LDP, the town benefits from strong existing employment provision which acts as an important element of the local and wider economy. Over 10 hectares of existing employment land is identified within Llandovery in the LDP with a range of uses including agricultural machinery & supplies, timber & builders supplies, specialist engineering, manufacturing and storage & distribution.



6.201 As referred to in the justification for a cluster based approach within the Revised LDP, Llandovery is a prime example of a service centre which provides for its surrounding communities, however it has been a challenging environment and it is typified by the non-delivery of any of the housing allocations within the adopted LDP.

### Service Centre - Llandeilo (including Ffairfach and Rhosmaen)

### Character

6.202 Llandeilo is an important historic market town on a sustainable transport performing a long established service centre role – supporting both its residents and the communities of the wider hinterland and outlying settlements.

6.203 Its position is also reflected within education provision with the recently development Ysgol Bro Dinefwr providing the secondary education provision for this area, with pupils from the old Ysgol Panycelyn now travelling to Llandeilo for this service.

6.204 The majority of Ffairfach to the south of Llandeilo is located within the flood risk zones as delineated within TAN15, and therefore much of the area cannot be developed.

### **Retail Provision**

6.205 Llandeilo has an established retail centre - this retail offer makes provision for local requirements, whilst also developing a reputation for quality provision serving high quality niche markets. In this respect the settlement has been successful in establishing itself as a retail destination.

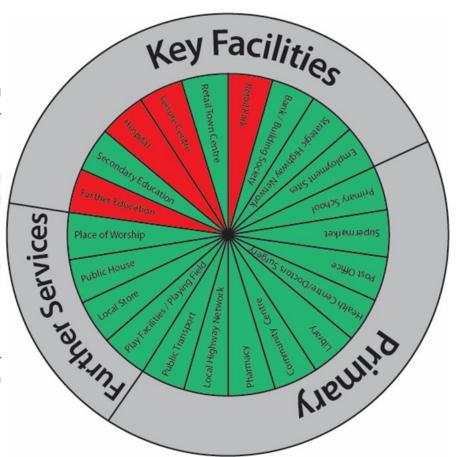
### **Housing Growth Provision**

6.206 In terms of housing delivery this has to some extent been impacted upon by the allocation within the existing adopted LDP of the Northern Quarter with some 215 residential units. Making up the bulk of the overall allocation of 257 residential units, this reflects the settlement's role and standing in hierarchical terms but through its non-delivery has curtailed growth opportunities within the settlement.

6.207 The Revised LDP seeks to reflect the issue of non-delivery by de-allocating a number of the allocations. This has seen the housing allocation figure reduce from 263 in the adopted LDP to 37 dwellings, with development limits being extended to allow appropriate small scale housing.

### **Employment Provision**

6.208 This Service Centre also provides an important employment contribution. This is met through existing provisions, but also through the proposed provision at Beechwood site. This supports opportunities to deliver for business needs in the area and from surrounding communities.



6.209 As referred to in the justification for a cluster based approach within the Revised LDP, Llandeilo is a prime example of a service centre which provides for its surrounding communities, however it has been a challenging environment and it is typified by the non-delivery of any of the housing allocations within the adopted LDP.

### **Service Centre - Llangadog**

### Character

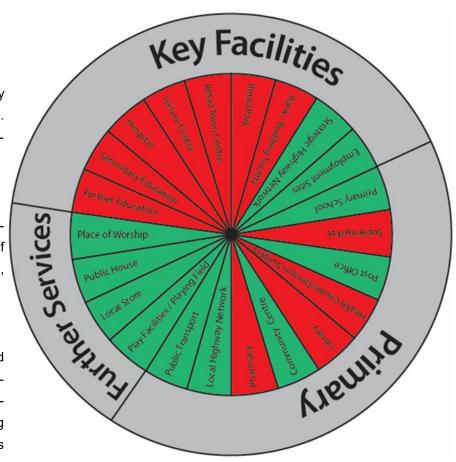
6.210 Located within the Tywi Valley, Llangadog is identified within the Wales Spatial Plan as a key settlement within the Tywi Valley Cluster. Llangadog is a relatively compact rural former market town. In close proximity to the A40 between Llandeilo and Llandovery, with access through its railway station to the Heart of Wales Railway line.

### **Retail Provision**

6.211 The settlement offers a local retail service including Post Office, Butchers, Newsagent and General Store as well as a hotel and a public house within a compact centre. It also includes a range of services and community facilities, including a primary school (currently undergoing improvements), healthcare and a community hall.

### **Housing Growth Provision**

6.212 In distribution terms, its role and position within the settlement framework for the Preferred Strategy (whilst supported by the services available and its role in terms of its surrounding communities) is balanced against the scale or size of the settlement which reflects its rural character and location. The current adopted LDP acknowledges this through the allocation of 37 units over two housing sites allocations. However it is noted that there has been to date limited delivery with 27 of the units remaining undeveloped.



6.213 The revised LDP seeks to rationalise the housing allocation figure with part of the existing housing allocation going forward, with the remainder being utilised as part of the school car park

### **Employment Provision**

6.214 Llangadog does not have any specific land allocated for employment purposes in the current adopted LDP, however, the town benefits from strong existing employment provision which acts as an important element of the local and wider economy. Over 8 hectares of existing employment land is identified for Llangadog within the LDP, including the site of the former Creamery which is now used for the manufacture of pet food.

6.215 As noted above the level of growth within the settlement has been limited, consequently the nature, and the scale of development allocated to the settlement has been reviewed with the supporting role of surrounding communities also a consideration in future distribution.

### Cluster 6 – Western Carmarthenshire

6.216 Given the area's predominately rural character and lesser population base, this cluster's classification is set at Tier 2- Service Centre and below.

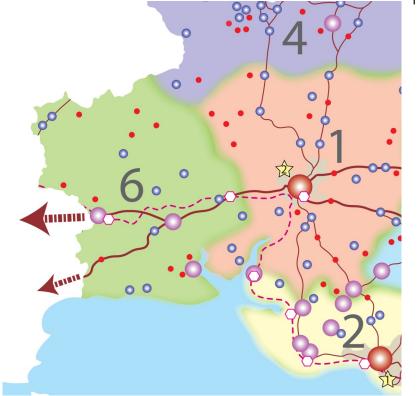
6.217 With its links to West Wales this cluster has traditionally seen development focus on the settlements of St. Clears and Whitland which perform the key service centre roles within this cluster and supports the social, employment, education and localised retail offer for the smaller settlements. The area is well connected to the wider transport network via the A40, A477 and the London – Fishguard railway route. The far north west of the cluster has good links on the A478 to Ceredigion and Pembrokeshire.

6.218 Its relationship to Pembrokeshire and its attractive coastline has seen a strong tourism offer develop with settlement, with Laugharne and Pendine making an important contribution to the overall sense of place and to the visitor economy. In terms of tourism, the offer in this character area (coastal based) is generally distinct from activity based tourism in the rural north of the County and those larger scale attractions in Cluster 2.

6.219 Within a Carmarthenshire context, many of the settlements look to Carmarthen as the major centre for larger retail and employment offers.

Principle Centre	N/A			
Service Centre	St Clears / Pwll T	rap	Whitland Laugharne	
Sustainable Villages	Bancyfelin Efailwen Glandy Cross Llanboidy	Lland Llang Llang	=	Llanmiloe Meidrim Pendine
Rural Villages	Blaenwaun Broadway Cross Inn Cwmbach	eth Cwi na	mfelin My-	Llanglydwen Llansadurnen Red Roses





### **Service Centre - St. Clears / Pwll Trap**

### Character

6.220 St. Clears is sustainably located in the western part of the county on the main transport corridor between Pembrokeshire, Carmarthenshire and beyond. It performs an important role in service and delivery terms, and supports a number of outlying settlements. It has an extensive range of facilities and services which is commensurate with a settlement of its position.

6.221 St Clears currently has issues surrounding currently limited capacity at St Clears Wastewater Treatment Works (WwTW) where there is currently limited capacity to accommodate further foul flows. It is hopeful that there will be upgrades made to the WwTW as part of the AMP7 programme, and therefore housing developments in general will look towards the middle term of the Revised LDP on the housing trajectory.

### **Retail Provision**

6.222 The retail offer within St. Clears is predominately focused within the town centre boundary and broadly on meeting local provision. Incorporating a mix of convenience and comparison retailers there is limited national high street representation. St Clears looks to Carmarthen as the main retail offer for this part of Carmarthenshire.

### Key Facilities uther Services Place of Worship Supermarket Public House Post Office

### **Housing Growth Provision**

6.223 The distribution of growth is proportionate to this role, locational context and its propensity to deliver, with 103 dwellings remaining undelivered from the 279 allocated within the adopted LDP.

6.224 In addition, planning permission has been granted on the former Butter Factory site which will change from a proposed mixed use site into a housing allocation.

### **Employment Provision**

6.225 The settlement has an established employment provision (existing and proposed), which benefits from its location on the A40. Carmarthen is situated 10 miles away, and much of the employment opportunities in the public sector / administration / service sector for the labour force of St Clears is located there

6.226 Given the above analysis, St Clears is a self-sufficient town with all the services and facilities appropriate for its scale. Given its strategic location, it is an important town for the development of new housing and employment, and a mixture in the scale of development is an important consideration.

6.227 St Clears also plays an important role in supporting other villages in proximity to it.

### **Service Centre - Whitland**

### Character

6.228 Whitland (as reflected in the Wales Spatial Plan) fulfils a service centre role at an important cross border location. Sustainably located on a key transport corridor between Pembrokeshire, Carmarthen and beyond, Whitland performs an important role in service terms which serves a number of small outlying settlements. The town has a railway station located on the Fishguard to Paddington Railway line.

6.229 The main centre of Whitland is located within the flood risk zone, and therefore consideration will be given to any proposed development.

### **Retail Provision**

6.230 The settlement provides an important retail offer serving the local and wider community through a mix of provision with the town centre predominately consisting of independent and local retailers with national representation limited to convenience retailers.

6.231 Whitland looks to Carmarthen as the main retail offer for this part of Carmarthenshire, whilst Narberth and its niche local markets also serves the town.

## Key Facilities cultinet Services **2nbeumarker** Place of Worship Public House

### **Housing Growth Provision**

6.232 The distribution of growth within the current adopted LDP is considered proportionate to its role and function, with 118 of the 205 residential units undelivered. There are some sites within Whitland that do have planning permission including 28 dwellings on part of the site at Whitland Creamery

6.233 In terms of housing completions the level of growth within the settlement has been limited to smaller scale development, the Revised LDP reflects this by de-allocating a number of the allocations. This has seen the housing allocation figure significantly with development limits being extended to allow appropriate small scale housing.

### **Employment Growth Provision**

6.234 The settlement has an established employment provision (existing and proposed), which benefits from its location on the A40.

6.235 A number of businesses occupy the units at Whitland Creamery, whilst there are established business at West Street and Whitand Industrial Park.

6.236 Given the above analysis, Whitland is a self-sufficient town with all the services and facilities appropriate for its scale. Given its strategic cross border location, it is an important town for the development of new housing and employment. Reference will however be had to the constraints arising from the settlement's partial location within areas of identified flood risk.

### **Service Centre - Laugharne**

### Character

6.237 Laugharne is recognised as a local centre in the Wales Spatial Plan which contributes as a significant centre for tourism. The settlement provides for local retail and other needs together with community facilities including a primary school, healthcare provision, public houses, and hotels and guest houses.

### **Retail Provision**

6.238 The settlement exhibits a local retail provision which includes a local food store. Much of the retail offer centres on tourism and culture.

### **Housing Growth Provision**

6.239 The settlement has witnessed a slow rate of housing growth during the current adopted LDP period, however recent development have taken place. Of the two allocations, the site at Pludds Meadow has seen the development of the estate road, and the site adjacent to Laugharne School has recently had planning permission.

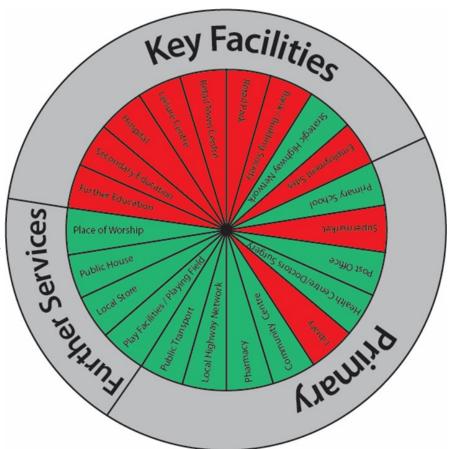
### **Employment Provision**

6.240 Whilst no employment provision is identified within the settlement, this is not inconsistent with its character and with its economic contribution centred on tourism and culture.

### Conclusion

6.241 Laugharne's coastal location, nature conservation, its historic environment and cultural legacy as well as its respective flood risk constraints are all matters which influence its potential to accommodate growth.

6.242 In terms of housing provision within the town, the scale of development is considered with a mixture of housing developments being proposed. The nature, and the scale of future growth of Laugharne has been reviewed with the supporting role of surrounding communities also being considered a consideration in future distribution.



### Tier 3 - Sustainable Villages

6.243 Sustainable Villages are by their very nature varied in type and function, and are often reflective of the County's diversity. The Deposit LDP recognises the role of such smaller settlements and their contribution to the creation of sustainable communities.

6.244 The contribution of these settlements is reflected within the Annual Monitoring Reports, with the analysis of AMR1 identifying that 15% of the houses permitted on large sites (+5 units) during 2015/16 were within SCs. This figure grew to 46% during AMR2 (2016/2017) and 9.6% in AMR3.

6.245 Many of the settlements identified as Sustainable Villages within the Deposit LDP are defined as Sustainable Communities (SC) within the current adopted LDP. The Key Services and Facilities in table 13 show the comparable nature of settlements which fall within this Tier, and their relationship to settlements within higher tiers of the hierarchy.

6.246 In considering the six clusters of the settlement hierarchy for Carmarthenshire, the following rationale is used to support the inclusions of settlements within Tier 3 of their respective clusters.

### Cluster 1 – Carmarthen and its Rural Areas

6.247 The sustainable villages making up Cluster 1 look towards Carmarthen to play the key service centre role, with employment opportunities within the town. These sustainable villages can provide homes for the workers of these employers, as well as functioning as self-sufficient communities in their own right. The villages have development potential within this cluster, and allows the diversity within the housing market, which supports and differs from the large scale developments seen within Carmarthen.

6.248 Many of these sustainable villages are also located on key transport routes (eg A48, A40, A484, A485) and possess a strong sense of place and Welsh identity. Reference is also made to their potential contribution in terms of tourism, most notably within those settlements located on the coast (Llansteffan), as well as those to the north (eg activity tourism at Brechfa), and providing a diverse mix and contributing to the overall offer.

6.249 In terms of meeting this housing need, large scale developers would not develop within these settlement, relying on small and medium scale builders to develop.

6.250 Appendix 2 below identifies the small sites completions that have taken place within this cluster, and the importance of small sites within the tier, not only in number terms, but how they contribute to the vibrancy and sustainability of their communities.

### Spatial Distribution of Tier 3, Cluster 1

6.251 310 dwellings are allocated within this tier of cluster 1, which equates to 4.4% of the overall housing allocation figure within the Deposit LDP.

### Cluster 2 - Llanelli and the Southern Gwendraeth Area

6.252 In terms of Cluster 2, these sustainable villages look towards Llanelli as well as further afield into the Swansea Bay Coastal Belt. area Mynyddygarreg and Five Roads are conducive to accommodating an appropriate level of development, with Mynyddygarreg in particular having a buoyant housing market. It has played a key role in supporting Kidwelly along the A484 corridor. Mynyddygarreg and Five Roads possess a sense of place providing opportunities for village life but within close proximity to key centres of employment (including Llanelli).

6.253 Llansaint / Broadway provides an attractive setting which supports Ferryside and the wider Towy Estuary in terms of the County's visitor economy potential.

6.254 Appendix 2 below identifies the small sites completions that have taken place within this cluster. Whilst small sites are an important housing supply component within each of the tiers, it provides an indication of the importance of housing allocations within this cluster. Each of these settlements fit comfortably in this tier of the hierarchy.

### Spatial Distribution of Tier 3, Cluster 2

6.255 95 dwellings are allocated within this tier of cluster 2, which equates to 1.36 % of the overall housing allocation figure within the Deposit LDP.

### **Cluster 3 – Amman and the Upper Gwendraeth**

6.256 The sustainable villages making up Cluster 3 look towards Ammanford / Cross Hands within the former western valley coalfield areas of the Amman and Gwendraeth

6.257 Llannon and Llanedi are also in a position to support the principal centres of Llanelli and Ammanford Cross Hands. For the purposes of meeting the housing requirement figure, and the spatial distribution of housing numbers, Llannon is linked to Ammanford, whilst Llanedi links to Hendy and Fforest, and therefore the Llanelli Cluster and any future growth will take this into consideration.

6.258 Cwmgwili, Maesybont and Foelgastell exhibit a strong sense of place in terms of village life and social fabric, whilst the housing market within these areas have been relatively buoyant. Whilst much of this area is post-industrial as oppose to rural, it is also a key heartland of the Welsh language for the County.

6.259 In terms of larger settlements within the Amman Valley area, they offer all the services and facilities required of a sustainable village, but they also look to larger cross border settlements.

6.260 Appendix 2 below identifies the small sites completions that have taken place within this cluster, and the importance of small sites within the tier, not only in number terms, but how they contribute to the vibrancy and sustainability of their communities, particularly in settlements which have seen limited large site developments.

6.261 Each of these settlements fit comfortably in this tier of the hierarchy

### Spatial Distribution of Tier 3, Cluster 3.

6.262 86 dwellings are allocated within this tier of cluster 3, which equates to 1.23% of the overall housing allocation figure within the Deposit LDP.

### Cluster 4 - Teifi

6.263 The sustainable villages making up Cluster 4 are predominantly located in the north west of the County on the Teifi Valley Corridor. They play a supporting role to Newcastle Emlyn, Llanybydder and Pencader. These sustainable villages are mainly rural in nature, and some play an important cross border role – notably with Ceredigion.

6.264 In the main, and similar to the Service centres within this cluster, the sustainable villages look to Carmarthen as the main principal centre for retail, and job opportunities outside of agriculture. The scale of overall growth distribution within each settlement, and the size of the sites within each settlement is an important consideration, particularly in supporting the Welsh language, and addressing the challenge of balancing diminishing rural facilities and services with the emphasis on retaining vibrant communities.

6.265 Appendix 2 below identifies the small sites completions that have taken place within this cluster, and the importance of small sites within the tier, not only in number terms, but how they contribute to the vibrancy and sustainability of their communities, particularly in settlements which have seen limited large site developments. Each of these settlements fit comfortably in this tier of the hierarchy

### Spatial Distribution of Tier 3, Cluster 4

6.266 209 dwellings are allocated within this tier of cluster 4, which equates to 3% of the overall housing allocation figure within the Deposit LDP.

### Cluster 5 - Upper Tywi Valley

6.267 Those sustainable villages making up Cluster 5 are predominantly located in the north east of the County on the Tywi Valley Corridor. They play a supporting role to Llandeilo, Llandovery and Llangadog and also have a cross border role with Powys and notably with the Brecon Beacons. These sustainable villages are mainly rural in nature and are spread over a large area, thus requiring a degree of self-sufficiency. As a result these settlements have a strong identity and sense of place.

6.268 Similar to the Service centres within this cluster, the sustainable villages look to Carmarthen and Ammanford / Cross Hands as the main principal centres for retail, and job opportunities outside of agriculture. The scale of overall growth distribution within each settlement, and the size of the sites within each settlement will be an important consideration, particularly in balancing the growth needs against the need to protect the environment.

6.269 Appendix 2 identifies the small sites completions that have taken place within this cluster, and the importance of small sites within the tier, not only in number terms, but how they contribute to the vibrancy and sustainability of their communities, particularly in settlements which have seen limited large site developments.

6.270 Each of these settlements fit comfortably in this tier of the hierarchy

### Spatial Distribution of Tier 3, Cluster 5

6.271 31 dwellings are allocated within this tier of cluster 5, which equates to 0.44% of the overall housing allocation figure within the Deposit LDP.

### **Summary of the Housing Supply in Tier 3**

Cluster	Number of dwellings within	Percentage of dwellings within
	Tier 3 by cluster	Tier 3 by cluster
Cluster 1	310	36.2%
Cluster 2	95	11.1%
Cluster 3	86	10%
Cluster 4	209	24.4%
Cluster 5	31	3.6%
Cluster 6	126	14.7%
Total	857	100%

Table 12

### Cluster 6 – Western Carmarthenshire

6.272 The sustainable villages making up Cluster 6 are predominantly located in the west of the County on the gateway to West Wales. They play a supporting role to St Clears, Whitland and Laugharne and also have a cross border role – notably with Pembrokeshire. The A40 and A477 routes are a key feature for this area, and offers diverse tourism opportunities, particularly along the coastline.

6.273 Similar to the Service centres within this cluster, the sustainable villages look to Carmarthen as the main principal centre for retail, and job opportunities outside of agriculture. The scale of overall growth distribution within each settlement, and the size of the sites within each settlement will be an important consideration, particularly in balancing the growth needs against the need to protect the environment.

6.274 A future consideration of this cluster will be the implications of changes within the Local Health Board and the potential development of a new hospital. The sustainable settlements within this cluster will support the diversity of house types within the housing market.

6.275 Appendix 2 below identifies the small sites completions that have taken place within this cluster, and the importance of small sites within the tier, not only in number terms, but how they contribute to the vibrancy and sustainability of their communities.

6.276 Each of these settlements fit comfortably in this tier of the hierarchy.

### Spatial Distribution of Tier 3, Cluster 6

6.277 126 dwellings are allocated within this tier of cluster 6, which equates to 1.8% of the overall housing allocation figure within the Deposit LDP.

**Tier 3 - Key Services and Facilities** 

				Key	Facili	ities				Prim	ary								Furt	her S	ervice	:S
	Further Education	Secondary Education	Hospital	Leisure Centre	Retail Town Centre	Retail Park	Bank / Building Society	Strategic Highway Network	<b>Employment Sites</b>	Primary School	Supermarket	Post Office	Health Centre / Doctors Surgery	Library	Community Centre / Hall	Pharmacy	Local Highway Network	Public Transport	Play Facilities /Playing Field	Local Store	Public House	Place of Worship
Cluster 1																						
Cynwyl Elfed																						
Llanybri																						
Llansteffan																						
Bronwydd																						
Cwmffrwd																						
Llangyndeyrn																						
Brechfa																						
Llangain																						
Idole / Pentrepoeth																						
Peniel																						
Alltwalis																						
Llanpumsaint																						
Llandyfaelog																						
Rhydargaeau																						
Llanarthne																						
Capel Dewi																						

Nantgaredig																			
Pontargothi																			
Llanddarog																			
Porthyrhyd																			
Cwmduad																			
***************************************	Cluster 2																		
Cluster 2																			
Mynyddygarreg																			
Five Roads / Horeb																			
Llansaint /																			
Llansaint / Broadway																			
_																			
Cluster 2 & 3																			
Llannon																			
Llanedi																			
***************************************																			
Cluster 3																			
Carmel																			
Cwmawili																			
Foelgastell																			
Ystradowen																			
Cluster 4																			
Drefach / Felindre																			
Waungilwen																			
Llangeler																			
Pentrecwrt																			
6000000000000000																			
Saron / Rhos Llanllwni																			

Capel Iwan											
Llanfihangel ar arth											
Trelech											
Pontyweli											
Cenarth											
New Inn											
Cluster 5											
Caio											
<b>Ffarmers</b>											
Llansawel											
Rhydcymerau											
Talley											
Cwrt Henri											
Llanfynydd											
Llanwrda											
Cwmdu											
Cwmifor											
Salem											
Abergorlech											
Cluster 6											
Llanboidy											
Glandy Cross											
Efailwen											
Llangynin											
Meidrim											
Bancyfelin											
Llangynog											
Pendine											
Llanddowror											
Llanmiloe											

#### Tier 4 - Rural Villages

6.278 Rural Villages represent those settlements which make lesser but nevertheless important contribution within their community. These are often settlements which will have previously exhibited certain services and facilities but which may no longer exist. Therefore whilst it may be argued their role and function has diminished, they still represent an established community that offers opportunities for small scale and appropriate new homes within rural settings. Such provision in itself makes and important contribution to rural areas, their communities and indeed their economies.

6.279 The consideration for new development of Tier 4 settlements is identified within Policy HOM3 of the Deposit LDP. This Policy seeks to be flexible but controlled in its approach to deliver new housing. This seeks to apportion an element of new housing by identifying the existing scale and opportunities within these settlements, and their growth is reflective of this.

6.280 The table in Appendix 1 identifies the key facilities and services that each of the settlements within this Tier possesses. It is clear that many of these settlements are rural in nature, with the distances of these settlements away from key services being evident.

Appendix 1 - Tier 4 Services and Facilities -

	Distance to Strategic Network (A roads)	ance to Local way Network (B Roads)	ance to nearest imary School	Distance to nearest Secondary School	Distance to Nearest Employment Sites	stance to nearest Supermarket	nce to nearest Post Office/Mobile	Location of nearest Doctor's Surgery
	Dista Net	Dist High	Dista Prir	Dist	Dist	Dist	Distanc C	Loca
Cluster 1								
Hermon	with 1 Miles	immediately on B4333	Cynwyl Elfed 2.2 Miles	7.9 Miles	7.8 miles	9.4 Miles	Cynwyl Elfed	Carmarthen
Abernant	within 4 Miles	within 4 Miles	School in village	7.4 Miles	7.2 miles	7.6 Miles	Cynwyl Elfed Talog (mobile)	Carmarthen
Blaenycoed	within 2 miles of A484	B4299 immediately on	Cynwyl Elfed 2.1 Miles	8.3 Miles	7.0 miles	7.5 Miles	Cynwyl Elfed	Carmarthen
Bancycapel	within 3 miles of A484	immeadiately on B4309	Llangyndeyrn 2.1 Miles	4.9 Miles	4 miles	4.1 Miles	Cynwyl Elfed	Carmarthen
Nantycaws	within 1 mile A48	immediatetly on	Llangunnor 2.9 Miles	5 Miles	3.7 miles	3.7 Miles	Carmarthen	Carmarthen
Croesyceiliog	within 1 mile of A484	within 3 mile	Llangunnor 2.8 Miles	3.4 Miles	2.8 miles	1.8 Miles	Carmarthen	Carmarthen
Crwbin	within 4 miles of A484	immediately on B4306	Bancffosfelen 1.2 Miles	7.6 Miles	2.6 miles	5.9 Miles	Bancffosfelen	Pontyberem
Felingwm Uchaf	within 2.1 Miles of A40	immediately on B4310	Nantgaredig 2.3 Miles	10.1 Miles	8.1 Miles	8.7 Miles	Brechfa Mobile Nantgaredig	Nantgaredig
Felingwm Isaf	within 1.7 Miles	immediately on B4310	Nantgaredig 2.3 Miles	10.1 Miles	8.1 Miles	8.7 Miles	Brechfa Mobile Nantgaredig	Nantgaredig
Llanegwad	immediately on A40	1.3 Miles	Nantgaredig 2.2 Miles	9.5 Miles	8 Miles	8 Miles	Llanarthney Mobile Dryslwyn	Nantgaredig
Pontantwn	within 2.5 Miles	immediately B4309	Llangyndeyrn 1.4 Miles	6.2 Miles	5 Miles	4.5 Miles	Kidwelly	Carmarthen
Nebo	within 3 miles of A484	immediately of B4301	Llanpumsaint 1.6 Miles	4.8 Miles	6 miles	5.9 Miles	Bronwydd(mobile) Rhydargaeau	Carmarthen
Talog	within 6.1 Miles of A484	within 4 miles of B4299	Abernant 3.2 Miles	8.5 Miles	7 Miles	7.6 Miles	Talog (mobile) Cynwyl Elfed	Carmarthen
Penybont	within 4 miles of A484	within 1 mile of B4299	Trelech 2.8 Miles	11.8 Miles	11 Miles	10.0 Miles	Talog (mobile) Cynwyl Elfed	Carmarthen
Whitemill	immediately on A40	within 6 miles of B4301	Abergwili 1.8 Miles	5.6 Miles	4 miles	4.4 Miles	Tanerdy, Abergwili (Mobile)	Nantgaredig/Carmarthe
Pont-Newydd	less than 3 miles of A484	within 1 mile of B4317	Carway 2.1 Miles	5.6 Miles	3.7 Miles	8.5 Miles	Carway	Pontyates
Pontarsais	immediately on A485	immediately on B4301	Llanpumsaint 1.6 Miles Miles	7.9 Miles	6.0 Miles	7.0 Miles	Rhydargaeau	Carmarthen
Cluster 2								
Cynheidre	within 4 miles of A476	immediately on B4309	Ponthenri 1.8 Miles	5.4 Miles	2 Miles	6.8 Miles	Five Roads (mobile)	Pontyates
Four Roads	within 2.5 miles of A484	immediately on B4309	Kidwelly 2.8 Miles	8.1 Miles	3.5 Miles	7.5 Miles	Carway	Kidwelly
Penymynydd	within 2.5 miles of A484	immediately on B4308	Trimsaran	0.8 Miles	4.5 Miles	3.6 Miles	1.4 Miles	Trimsaran
•								
Cluster 3	within O miles of A40	in an a distale P4040	Destant A Mile	0.0 MHz -	4.0	0.0 Miles	Destant	Don't have a
Capel Seion	within 3 miles of A48	immediately B4310 2.3 miles of B4300	Drefach 1 Mile	3.2 Miles	1.9 miles	9.8 Miles	Drefach	Pontyberem
Derwydd Heol Ddu	immediately on A483 within 1 mile of A474	immediately on B road	Llandybie 1.8 Miles Ammanford 2.3 Miles	4.3 Miles 2.6 Miles	1.8 Miles 1.4 miles	1.8 Miles 3 Miles	Llandybie Glanamman	Llandybie Ammanford
Maesybont	within 2 miles of A48	immediately B4297	Cefneithin 3.4 Miles	3.1 Miles	3.9 miles	3.3 Miles	Penygroes / Carmel (mobile)	Cross Hands
Milo	within mile of A476	within 2 miles of B4300	Llandybie 2.7 Miles	3.3 Miles	1.8 miles	4.9 Miles	Llandybie	Llandybie
Pantllyn	less than 1.5 Mile of A476	within 3 miles of B4300	Llandybie 1.1 Miles	4.1 Miles	1.2 miles	4.8 Miles	Llandybie	Llandybie
Pentregwenlais	immediately on A483	within 3 miles of B4300	Llandybie 1.1 Miles	3.4 Miles	1.3 miles	1.0 Miles	Llandybie	Llandybie
Temple Bar	immediately on A476	within 3 miles of B4300	Gorslas 3.1 Miles	3.9 Miles	3.1 miles	3.2 Miles	Penygroes / Carmel (mobile)	Cross Hands
Cefnbrynbrain	immediately on A4068	not immediate	Brynamman 2.3 Miles	8.5 Miles	2.3 miles	3.0 Miles	Cwmllynfell	Brynamman
Rhosamman	immediately on A4068	not immediate	Brynamman 1.3 Miles	7.5 Miles	1.3 miles	7.6 Miles	Cwmllynfell	Brynamman
Drefach (Llandyfan)	within 2 miles of A483	immediately on B road	Llandybie/Garnant	3.0 Miles	<4 Miles	2.5 Miles	Cilyrychen	Llandybie
Stag and Pheasant	immediately on A476	within 1 miles of B4297	Gorslas 1.7 Miles	5.0 Miles	< 3miles	2.5 Miles	Penygroes / Carmel (mobile)	Cross Hands
Mynyddcerrig	within 3 miles of A48	less than 2 miles of B4310	Drefach 2.3 Miles	4.6 Miles	3.0 miles	10.6 Miles	Drefach	Pontyberem

	Distance to nearest Library / Mobile Library	Access to bank or mobile bank?	Access to regular Public Transport	Access to Active Travel Route	Pedestrian Access to other settlements (Yes or No)	Access to electric charging point	Local Store (Yes or No)	Public House (Yes or No)	Place of Worship (Yes or No)	Community Centre / Hall (Yes or No)	Play Facilities / Playing
Cluster 1					,				1	1	
Hermon	~4km Cynwyl Elfed	~13km Newcastle Emlyn	Yes	No	No	No	No	No	Yes	No	
Abernant	~6.5km Cynwyl Elfed/Meidrim	~11km Carmarthen	No	~2km from NCR	No	No	No	No	Yes	No	
Blaenycoed	Attended by mobile library	~11km Carmarthen	No	~3km from NCN	No	No	No	No	Yes	No	
Bancycapel	~7km Carmarthen	~7km Carmarthen	Yes	~1.8km from NCN	No	No	No	No	Yes	No	
Nantycaws	~6km Carmarthen	~6km Carmarthen	Yes	No	No	No	No	No	Yes	No	
Croesyceiliog	~5km Carmarthen	~5km Carmarthen	Yes	Yes immediately on NCN	No	No	No	No	No	No	
Crwbin	~4km Pontyberem	~9km Tumble	Yes	No	No	No	No	No	Yes	No	
Felingwm Uchaf	~3.5km Nantgaredig	~13.5km Carmarthen	Yes	~4km from (aspirational) Tywi Valley Path	No	No	No	Yes	No	Yes	
Felingwm Isaf	~2.5km Nantgaredig	~13km Carmarthen	Yes	~3.5km from (aspirational) Tywi Valley Path	No	No	No	No	No	No	Τ
Llanegwad	~3km Nantgaredig	~13km Carmarthen/Llandeilo	Yes	~1km from (aspirational) Tywi Valley Path	No	No	No	No	Yes	No	
Pontantwn	~5.5km Pontyates	~9km Carmarthen	Yes	~3.5 from aspirational Active Travel Route	No	No	No	No	No	No	
Nebo	~2km Llanpumpsaint	~9km Carmarthen	Yes	~3.7km from NCN	No	No	No	Yes	Yes	No	T
Talog	~4.5km Blaenycoed	~11.5km Carmarthen	Yes	Yes immediately on NCN	No	No	Yes	No	Yes	Yes	
Penybont	~5km Nantgaredig	~15km Carmarthen	Yes	Yes immediately on NCN	No	No	No	No	Yes	Yes	
Whitemill	~3km Nantgaredig	~7km Carmarthen	Yes	~2.4km from aspirational Active Travel Route	No	No	Yes	No	No	No	
Pont-Newydd	~3km Mynyddygarreg	~11km Tumble/Llanelli/Burry Port	No	Adjacent to aspirational Active Travel Route	No	No	No	No	No	No	
Pontarsais	~3.5km Llanpumpsaint	~10km Carmarthen	Yes	No	No	No	No	No	No	No	
Cluster 2											
Cynheidre	~3km Pontyates	~9km Llanelli	Yes	Yes immediately on NCN	No	No	No	No	No	No	
Four Roads	~3km Pontyates/Mynyddygarreg	~12km Burry Port	Yes	~4.6km from aspirational Active Travel Route	No	No	No	No	No	No	
Penymynydd	<1 Mile	~6km Llanelli	Yes	Immediately on Active Travel Route	No	No	No	No	No	No	
Cluster 3											
Capel Seion	~2.5km Mynyddcerrig/Drefach	~3km Tumble	Yes	Immediately on aspirational Active Travel Route	No	No	No	No	Yes	No	Т
Derwydd	~6km Llandeilo	~6km Llandeilo	Yes	~2.9km from aspirational Active Travel Route	No	No	No	Yes	No	No	T
Heol Ddu	~4km Ammanford	~4km Ammanford	No	~1.5km from Active Travel Route (ERM)	No	No	No	No	No	No	T
Maesybont	~5.5km Crosshands	~8.5km Tumble	Yes	~2.8km from aspirational Active Travel Route	No	No	No	No	No	No	T
Milo	~8km Llandeilo/Ammanford	~8km Llandeilo/Ammanford	Yes	~3.5km from aspirational Active Travel Route	No	No	No	No	No	No	T
Pantllyn	~6km Ammanford/Crosshands	~6km Ammanford	Yes	~2.5km from aspirational Active Travel Route	No	No	No	No	No	No	$\dagger$
Pentregwenlais	~5km Ammanford	~5km Ammanford	Yes	~0.7km from aspirational Active Travel Route	No	No	No	No	No	No	$\uparrow$
Temple Bar	~6.5km Crosshands	~7.5km Llandeilo	Yes	~4.2km from aspirational Active Travel Route	No	No	No	Yes	No	No	T
Cefnbrynbrain	~2km Ystradowen	~8km Ystradgynlais	Yes	Yes immediately on NCN	No	No	No	No	No	No	1
Rhosamman	~2km Brynamman	~9km Ystradgynlais	Yes	Yes immediately on NCN	No	No	No	No	No	No	$\top$
Orefach (Llandyfan)	~6.5km Ammanford/Glanamman	~6.5 Llandeilo/Ammanford	Yes	~3km from aspirational Active Travel Route	No	No	No	No	Yes	No	
Stag and Pheasant	~4km Crosshands	~7km Tumble	Yes	~500m to aspirational Active Travel Route	Yes	No	No	Yes	No	No	
Mynyddcerrig	Attended by mobile library			~700m to aspirational Active Travel Route	1	No		l	No	Yes	

	Distance to Strategic Network (A roads)	Distance to Local Highway Network (B Roads)	Distance to nearest Primary School	Distance to nearest Secondary School	Distance to Nearest Employment Sites	Distance to nearest Supermarket	Distance to nearest Post Office/Mobile	Location of nearest Doctor's Surgery
Cluster 4								
Penboyr	less than 3 miles A484	within 2 miles of B4333	Saron 3.3 Miles	5.6 Miles	9.3 miles	5.6 Miles	Saron (mobile), Felindre	Newcastle Emlyn
Drefelin	less than 1 mile	within 2 miles of B4334	Felindre 0.7 Miles	4.7 Miles	9.1 miles	4.7 Miles	Felindre	Pontwelly
Cwmpengraig	lees than 3 miles	within 3 miles of A484	Felindre Penboyr 1.1 Miles	5.1 Miles	9.2 miles	5.1 Miles	Felindre	Newcastle Emlyn
Cwmhiraeth	less than 1 mile	within 2 miles of B4334	Felindre 1.0 Miles	3.4 Miles	9.6 miles	3.4 Miles	Felindre	Newcastle Emlyn
	+							-
Pentrecagal	immediately on A484	immediately on a B road	Felindre 1.7 Miles	2.3 Miles	2.3 miles	2.3 Miles	Newcastle Emlyn	Newcastle Emlyn
Gwyddgrug	immediately on A485	1.3 miles from B4459	Pencader 1.5 Miles	13.9	6.6 miles	12.2 Miles	Pencader	Pencader
Dolgran	less than 3 miles	less than 1.2 Miles	Pencader 1.7 Miles Saron SA44 5EB 2.8 Miles Pencader SA39	12.7 Miles	within 1 mile	11.9 Miles	Pencader	Pencader
Bancyffordd	with 1.5 Mile	within 2 miles of B4336	9AA	7.7 Miles	7.6 miles	7.7 Miles	Saron (mobile), Llandysul	Pencader
Bryn Iwan	within 7 miles of A484	immediately on B4299	Trelech 5.1 Miles	7.1 Miles	<6 Miles	12.0 Miles	Felindre	Newcastle Emlyn
Pencarreg	immediately on A485	within 1 mile of B4337	Llanybydder 1.5 Miles	18.2 Miles	1.1 miles	3.8 Miles	Llanybydder	Llanybydder
01								
Cluster 5	1.0 Mile	within 4 2 Miles of A422	Cumpany 5 C Miles	Llandavani 40 Milaa	0.4 miles	4.0.14	Lagrantes Harauhi Mahila	Lampatan
Ffaldybrenin	+	within 1.2 Miles of A482	Cwmann 5.6 Miles	Llandovery 13 Miles	9.1 miles	4.8 Miles	Lampeter, Llangybi Mobile	Lampeter
Crugybar	< 0.5 Mile A482	immediately on B4302	Talley 4.2 Miles	12.2 Miles	9.1 miles	10.0 Miles	Llanswael (mobile)	Llandovery
Cwm-du	within 5 miles of A40 within 0.5 Miles of A40 and	within 1 mile of B4302	Talley 1.7 Miles	7.6 Miles	6.6 miles	12.4 Miles	In the village	Llandeilo
Ashfield Row	A4069	immediately on a B road	Llangadog 1 mile	5.8 Miles	within 2 miles	5.3 Miles	Llangadog	Llandovery
Felindre (Llangadog)	<less a="" a4069<="" mile="" td="" than="" to=""><td>immediately on a B road</td><td>Llangadog</td><td>6.8 Miles</td><td>within 2 miles</td><td>6.3 Miles</td><td>Llangadog</td><td>Llandovery</td></less>	immediately on a B road	Llangadog	6.8 Miles	within 2 miles	6.3 Miles	Llangadog	Llandovery
Cynghordy	Immediately on a483	immediately on a B road	Llandovery 4.4 Miles	4.6 Miles	4.4 miles	4.9 Miles	Llandovery	Llandovery
Golden Grove	within 3 miles of A483	immediately on B4300	Ffairfach 3.6 Miles	3.0 Miles	3.8 miles	5.3 Miles	Carmel (mobile)	Llandeilo
Broad Oak	immediately on A40	within 2 miles of B4300	Cwrt Henri 2.3 Miles	4.2 Miles	3.7 miles	6.3 Miles	Dryslwyn	Llandeilo
Trapp	within 2 miles of A483	within 3 miles of B4300	Ffairfach 2.2 Miles	2.5 Miles	3.3 miles	3.3 Miles	Ffairfach (mobile)/ Llandeilo	Llandeilo
Manordeilo	immediately on A40	within 3 miles of B4302	Llangadog 3.0 Miles	4.5 Miles	within 2 miles	3.8 Miles	Ffairfach (mobile)/ Llandeilo	Llandeilo
Penybanc	less than a mile from A40	less than 3 miles from B4300	Llandeilo 1.7 Miles	1.7 Miles	within 2 miles	<2 Miles	Ffairfach (mobile)/ Llandeilo	Llandeilo
Felindre, Dryslwyn	less than 1km to A40	immediately on B4297	Cwrt Henri 1.1 Miles	5.5 Miles	5.9 miles	5.9 Miles	Llangadog	Nantgaredig
Dryslwyn	less than a mile to A40	immediately on B4297	Cwrt Henri School 1.1 Miles	5.5 Miles	5.9 miles	5.9 Miles	In the village (Mobile)	Nantgaredig
Rhydcymerau	within 6 miles of A482	immediately on B4337	Llanybydder 5.2 Miles	14.8 Miles	19 miles	10.3 Miles	Llandovery	Llanybydder
Waunystrad Meurig	immediately on A4069	4 miles	Llangadog 0.5 Miles	6.1 Miles	within 1 mile	7.1 Miles	Llangadog	Llangadog
Bethlehem	immediately A476	less than 3 miles from B4300	Llangadog 0.5 Miles	4.8 Miles	within 1 mile	3 Miles	In the village (Mobile)	Llandeilo
Capel Isaac	3.1 Miles	4.5 Miles to B4302	Talley SA19 7YH, 5.6 Miles	5.9 Miles	5.1 miles	5.3 Miles	Llandeilo Ffairfach (mobile)	Llandeilo
Llangathen	< 1 mile from A40	immediately B4300	Cwrt Henri 2.0 Miles	3.8 Miles	4.0 miles	4.2 Miles	Dryslwyn	Llandeilo
Llansadwrn	within 2km of A40	B4302 4.6 Miles	Llangadog 4.8 Miles	7.5 Miles	7.5 miles	9.3 Miles	Llanwrda (mobile) Llangadog	Llandovery
Rhandirmwyn	<4miles	< 1 Miles	Llandovery 6.9 Miles	6.9 Miles	6.9 miles	7.5 Miles	Llandovery	Llandovery
Porthyrhyd	1.3 miles	immediately on B road	Llandarog 1.4 Miles	9.6 Miles	5.1 miles	6.7 Miles	Llandovery	Llandovery
Pumsaint	immediately on A482	less than 2 miles to B4302	Cwmann 7.3 Miles	14.1 Miles	10.5miles	11.2 Miles	Llanwrda (mobile) Llangadog	Llandovery
Siloh	< 4 Miles	immediately on a B road	Llandovery	2.7 Miles	<3 Miles	3.3 Miles	Llandovery	Llandovery
Cilycwm	less than 4 Miles to A40	immediately on a B road	Llandovery 3.8 Miles	4.1 Miles	3.8 miles	4.4 Miles	Llandovery	Llandovery
Cluster 6								
Cwmfelin Mynach	within 6 miles of A40	within 1.3 miles	Llanboidy 1.7 Miles	6.9 Miles	6.7 miles	6.7 miles	Blaenwaun (mobile) Llanboidy	Whitland

	Distance to nearest Library / Mobile Library	Access to bank or mobile bank?	Access to regular Public Transport	Access to Active Travel Route	Pedestrian Access to other settlements (Yes or No)	Access to electric charging point	Local Store (Yes or No)	Public House (Yes or No)	Place of Worship (Yes or No)	Community Centre / Hall (Yes or No)	Play Facilities / Playing Field (Yes or No)
Cluster 4											
Penboyr	~3.5km Drefach-Felindre	~9km NCE	No	No	No	No	No	No	No	Yes	No
Drefelin	~2km Drefach-Felindre	~7.5km NCE/Llandysul	No	No	No	No	No	No	No	No	No
Cwmpengraig	~3km Drefach-Felindre	~8km NCE	No	No	No	No	No	No	Yes	No	No
Cwmhiraeth	~2km Drefach-Felindre	~5.5km NCE	Yes	No	No	No	No	No	No	No	No
Pentrecagal	~2km Drefach-Felindre	~3.5km NCE	Yes	~2.3km from NCN	No	No	No	No	No	No	No
Gwyddgrug	~2km Pencader	~10km Llandysul/Llanybydder	Yes	No	No	No	No	No	No	No	No
Dolgran	~2.5km Pencader	~9.5km Llandysul	No	No	No	No	No	No	No	No	No
Bancyffordd	~4km Llandysul	~4km Llandysul	No	~2km from NCN	No	No	No	No	No	No	No
Bryn Iwan	~5km Trelech	~11km NCE	Yes	~4.3km to NCN	No	No	No	No	No	No	No
Pencarreg	~2km Llanybydder	~2km Llanybydder	Yes	~2.3km to NCN	No	No	No	No	No	No	No
Cluster 5											
Ffaldybrenin	~1.5km Ffarmers	~8km Lampeter	Yes	No	No	No	No	No	Yes	No	No
Crugybar	Attended by mobile library	~15km Llandovery	Yes	No	No	No	No	No	No	Yes	No
Cwm-du	~2.5km Talley	~11km Llandeilo	Yes	No No	No	No	Yes	Yes	No	No	No
Owin du	2.0km railey	- Tritil Liandono	103	110	140	140	103	103	140	140	140
Ashfield Row	~1.5km Llangadog	~9km Llandeilo	Yes	Immediately on aspirational Active Travel Route	No	No	No	No	No	No	No
Felindre (Llangadog)	Attended by mobile library	~10km Llandovery	Yes	~0.9km from aspirational Active Travel Route	No	No	No	No	No	No	No
Cynghordy	~6.5km Cilycwm/Llandovery	~7km Llandovery	Yes	No	No	No	No	No	Yes	No	Yes
Golden Grove	~6km Llandeilo	~6km Llandeilo	Yes	~0.9km from (aspirational) Tywi Valley Path	No	No	No	No	Yes	No	No
Broad Oak	~6.5km Llandeilo	~6.5km Llandeilo	Yes	~2.5km from (aspirational) Tywi Valley Path	No	No	No	No	No	No	No
Trapp	~5km Llandeilo	~5km Llandeilo	No	~4.2km from aspirational Active Travel Route	No	No	No	Yes	No	No	No
Manordeilo	~4.5km Llangadog	~6km Llandeilo	Yes	Immediately on aspirational Active Travel Route	No	No	No	No	No	No	No
Penybanc	~3km Llandeilo	~1.5 Ammanford	No	~2.2km from aspirational Active Travel Route	No	No	No	No	No	No	No
Felindre, Dryslwyn	~10km Llandeilo	~10km Llandeilo	Yes	~1.5km from (aspirational) Tywi Valley Path	No	No	No	No	No	No	No
Dryslwyn	~10km Llandeilo	~10km Llandeilo	Yes	~0.7km from (aspirational) Tywi Valley Path	No	No	No	No	No	No	No
Rhydcymerau	Attended by mobile library	~8km Llanybydder	Yes	No	No	No	No	No	Yes	No	No
Waunystrad Meurig	~1km Llangadog	~10.5km Llandeilo	Yes	~0.3km from aspirational Active Travel Route	No	No	No	No	Yes	No	No
Bethlehem	~3.5km Llangadog	~8.5km Llandeilo	No	~3km to aspirational Active Travel Route	No	No	No	No	Yes	Yes	No
Capel Isaac	~9km Llandeilo	~9km Llandeilo	Yes	No	No	No	No	No	No	No	No
Llangathen	~7km Llandeilo	~7km Llandeilo	No	~1.6km to (aspirational) Tywi Valley Path	No	No	No	No	Yes	No	No
Llansadwrn	~3km Llanwrda	~11km Llandovery	Yes	~3km to aspirational Active Travel Route	No	No	No	No	Yes	No	No
Rhandirmwyn	~5.5km Cilycwm	~11km Llandovery	Yes	No	No	No	Yes	Yes	Yes	No	No
Porthyrhyd	~5.5km Cilycwm	~8.5km Llandovery	No	Yes immediately on NCN	No	No	No	No	Yes	No	No
Pumsaint	Attended by mobile library	~17km Llandovery	Yes	No	No	No	Yes	Yes	Yes	Yes	No
Siloh	~4km Cilycwm/Llandovery	~4km Llandovery	Yes	~4km from Active Travel Route (ERM)	No	No	No	No	No	No	No
Cilycwm	Attended by mobile library	~6km Llandovery	No	No	No	No	No	Yes	Yes	No	Yes
Cluster 6											
Cwmfelin Mynach	~2.5km Llanboidy	~11km Whitland/St Clears	Yes	No	No	No	No	No	Yes	No	No

	Distance to Strategic Network (A roads)	Distance to Local Highway Network (B Roads)	Distance to nearest Primary School	Distance to nearest Secondary School	Distance to Nearest Employment Sites	Distance to nearest Supermarket	Distance to nearest Post Office/Mobile	Location of nearest Doctor's Surgery
Cwmbach	within 7 Miles of A40	within 0.5 Miles of B Road	Llanboidy 3.5 Miles	8.2 Miles	7.7miles	7.7miles	Blaenwaun (mobile) Llanboidy	St Clears
Blaenwaun	within 7 Miles of A40	immediately on B road	Trelech 5.7 Miles	8.3 Miles	8.1 miles	8.1 miles	Blaenwaun (mobile) Llanboidy	St Clears/Whitland
Llanglydwen	within 9 miles of A40	immediately on B road	Efailwen 3.6 Miles	8.8 Miles	9.0 miles	9.0 miles	Whitland	Whitland
Cwmfelin Boeth	within 2km of A40	immediately on B road	Llanboidy Whitland 1.6 miles	1.4 Miles	1.6 miles	1.6 miles	Whitland	Whitland
Cross Inn	immediately on A4066	immediately on B road	Laugharne <2 Miles	3.8 Miles	3.0 miles	3.0 miles	Laugharne	Laugharne
Llansadurnen	within one mile of A4066	immediately on B road	Laugharne 3.4 Miles	6.7 Miles	5.8 miles	5.8 miles	Laugharne	Laugharne
Broadway	immediately on A4066	immediately on B road	Laugharne 2.3 Miles	5.6 Miles	4.7 miles	4.7 miles	Laugharne	Laugharne
Red Roses	within one mile	immediately on B road	Whitland 4.5 Llanmiloe	6.3 Miles	4.5 miles	4.5 miles	Tavernspite (mobile) Llanmiloe	St Clears
Llanfallteg	within 2 miles	immediately on B road	Efailwen, Llanboidy	10.3 Miles	5.2 miles	5.2 miles	Whitland	Whitland

	Distance to nearest Library / Mobile Library	Access to bank or mobile bank?	Access to regular Public Transport	Access to Active Travel Route	Pedestrian Access to other settlements (Yes or No)	Access to electric charging point	Local Store (Yes or No)	Public House (Yes or No)	Place of Worship (Yes or No)	Community Centre / Hall (Yes or No)	Play Facilities / Playing Field (Yes or No)
Cwmbach	~3.5km Blaenwaen	~12.5km Whitland/St Clears	Yes	No	No	No	No	No	Yes	No	No
Blaenwaun	Attended by mobile library	~13km Whitland/St Clears	Yes	No	No	No	No	Yes	No	No	No
Llanglydwen	Attended by mobile library	~14.5km Whitland	Yes	No	No	No	No	Yes	No	No	No
Cwmfelin Boeth	~2.5km Whitland	~2.5km Whitland	Yes	No	No	No	No	No	No	No	No
Cross Inn	~2.5km Laugharne	~5km St Clears	Yes	Yes immediately on NCN	No	No	No	No	No	No	No
Llansadurnen	Attended by mobile library	~9.5km St Clears	No	~1.2km from NCN	No	No	No	No	Yes	No	No
Broadway	~1km Laugharne	~7.5km St Clears	Yes	~1km from NCN	No	No	No	Yes	No	No	No
Red Roses	~6km Pendine	~7km Whitland	Yes	~3.9km from NCN	No	No	No	No	No	No	No
Llanfallteg	~5.5km Login	~8.5km Whitland/Narberth	Yes	No	No	Yes	No	No	Yes	Yes	No

# Appendix 2 – Small Site Completion by Cluster

Settlement	Tier	Cluster	2015/16	2016/17	2017/18	2018/19	Total
Carmarthen	Tier 1	Cluster 1	11	2	3	0	16
Meinciau /	1101 1	- Cidotoi i	1 ''	_		<u> </u>	
Pontyates							
/Ponthenri	Tier 2	Cluster 1	9	3	2	5	19
Porthyrhyd	Tier 3	Cluster 1	0	1	0	0	1
Llanddarog	Tier 3	Cluster 1	1	0	0	1	2
Llanarthne	Tier 3	Cluster 1	0	1	1	1	3
Llandyfaelog	Tier 3	Cluster 1	1	1	0	0	2
Idole	Tier 3	Cluster 1	0	0	1	1	2
Cwmffrwd	Tier 3	Cluster 1	0	0	2	0	2
Llangain	Tier 3	Cluster 1	0	0	0	1	1
Llansteffan	Tier 3	Cluster 1	0	0	3	1	4
Llanpumsaint	Tier 3	Cluster 1	1	0	1	0	2
Capel Dewi	Tier 3	Cluster 1	0	2	0	0	2
Nantgaredig	Tier 3	Cluster 1	1	1	1	0	3
Peniel	Tier 3	Cluster 1	0	1	0	2	3
Rhydargaeau	Tier 3	Cluster 1	1	0	0	1	2
Pontargothi	Tier 3	Cluster 1	0	1	1	1	3
Brechfa	Tier 3	Cluster 1	0	0	0	1	1
Croesyceiliog	Tier 4	Cluster 1	1	0	0	0	1
Pontarsais	Tier 4	Cluster 1	0	0	1	0	1
Penybont	Tier 4	Cluster 1	0	0	0	0	0
FelingwmUchaf	Tier 4	Cluster 1	0	1	1	1	3
Pontantwn	Tier 4	Cluster 1	0	1	0	0	1
Whitemill	Tier 4	Cluster 1	0	1	0	0	1
Abernant	Tier 4	Cluster 1	1	0	0	0	1
Total			27	16	17	16	76

Settlement	Tier	Cluster	2015/16	2016/17	2017/18	2018/19	Total
Llanelli	Tier 1	Cluster 2	11	8	17	15	51
Hendy	Tier 2	Cluster 2	0	1	0	1	2
Kidwelly	Tier 2	Cluster 2	0	0	2	1	3
Burry Port / Pembrey	Tier 2	Cluster 2	0	2	4	0	6
Mynyddygarreg	Tier 2	Cluster 2	1	2	0	1	4
Trimsaran	Tier 2	Cluster 2	0	0	0	3	3
Carway	Tier 2	Cluster 2	0	1	1	0	2
Llangennech	Tier 2	Cluster 2	0	2	1	0	3
Five Roads	Tier 3	Cluster 2	0	2	1	3	6
Llansaint	Tier 3	Cluster 2	0	1	0	1	2
Penymynydd	Tier 4	Cluster 2	0	0	1	0	1
Total			12	19	27	25	83

Settlement	Tier	Cluster	2015/16	2016/17	2017/18	2018/19	Total
Ammanford	Tier 1	Cluster 3	4	4	3	6	17
Penygroes	Tier 1	Cluster 3	0	1	4	1	6
Cefneithin	Tier 1	Cluster 3	0	0	3	2	5
Cross Hands	Tier 1	Cluster 3	1	2	1	5	9
Gorslas	Tier 1	Cluster 3	5	1	0	1	7
Drefach	Tier 1	Cluster 3	0	0	1	0	1
Blaenau / Caerbryn	Tier 1	Cluster 3	0	2	1	4	7
Saron	Tier 1	Cluster 3	1	0	0	1	2
Llandybie	Tier 1	Cluster 3	0	2	1	1	4
Tycroes	Tier 1	Cluster 3	1	0	1	2	4
Tumble	Tier 1	Cluster 3	0	7	0	4	11
Garnant / Glanamman	Tier 2	Cluster 3	1	1	3	2	7
Brynamman	Tier 2	Cluster 3	1	1	1	1	4
Pontyberem	Tier 2	Cluster 3	5	0	1	4	10
Foelgastell	Tier 3	Cluster 3	1	1	0	1	3
Ystradowen	Tier 3	Cluster 3	4	1	1	0	6
Cwmgwili	Tier 3	Cluster 3	0	0	1	0	1
Llannon	Tier 3	Cluster 3	0	1	1	0	2
Mynyddcerrig	Tier 4	Cluster 3	0	0	1	0	1
HeolDdu	Tier 4	Cluster 3	1	0	1	0	2
Maesybont	Tier 4	Cluster 3	0	0	1	0	1
Total			25	24	26	35	110

Settlement	Tier	Cluster	2015/16	2016/17	2017/18	2018/19	Total
Newcastle Emlyn	Tier 2	Cluster 4	0	1	0	1	2
Pencader	Tier 2	Cluster 4	1	1	0	1	3
Llanybydder	Tier 2	Cluster 4	0	1	2	1	4
Llanllwni	Tier 3	Cluster 4	2	0	0	0	2
Saron / Rhos	Tier 3	Cluster 4	2	4	0	0	6
Pentrecwrt	Tier 3	Cluster 4	0	1	1	0	2
DrefachFelindre,	Tier 3	Cluster 4	0	1	1	3	5
Saron, Llangeler	Tier 3	Cluster 4	0	0	0	1	1
Waungilwen	Tier 3	Cluster 4	0	0	1	1	2
Capel Iwan	Tier 3	Cluster 4	0	1	0	3	4
Pontweli	Tier 3	Cluster 4	1	0	2	0	3
Cwmann	Tier 3	Cluster 4	0	2	0	0	2
Pencarreg	Tier 4	Cluster 4	0	0	1	0	1
Pentrecagal	Tier 4	Cluster 4	0	0	0	2	2
bancyffordd	Tier 4	Cluster 4	0	1	0	0	1
Dryslwyn	Tier 4	Cluster 4	3	1	0	0	4
Gwyddgrug	Tier 4	Cluster 4	0	0	0	0	0
Total			9	14	8	13	44

Settlement	Tier	Cluster	2015/16	2016/17	2017/18	2018/19	Total
Llandovery	Tier 2	Cluster 5	2	0	2	1	5
Llangadog	Tier 2	Cluster 5	0	0	0	1	1
Llandeilo	Tier 2	Cluster 5	2	0	3	0	5
Talley	Tier 3	Cluster 5	0	0	3	0	3
Caio	Tier 3	Cluster 5	0	0	1	0	1
Salem	Tier 3	Cluster 5	1	1	0	2	4
Llansawel	Tier 3	Cluster 5	2	1	3	0	6
Llanddowror	Tier 3	Cluster 5	0	0	0	3	3
Llanfynydd	Tier3	Cluster 5	0	1	1	1	3
Cwmifor	Tier 3	Cluster 5	0	1	0	1	2
Llanwrda	Tier 3	Cluster 5	0	0	0	1	1
							0
Ffarmers	Tier 3	Cluster 5	0	2	0	0	2
Ffaldybrenin	Tier 4	Cluster 5	1	0	1	0	2
Pumpsaint	Tier 4	Cluster 5	0	1	0	1	2
Llangathen	Tier 4	Cluster 5	1	0	1	1	3
Llansadwrn	Tier 4	Cluster 5	0	0	0	2	2
Rhandirmwyn	Tier 4	Cluster 5	1	0	0	1	2
Capel Isaac	Tier 4	Cluster 5	1	0	1	0	2
Cynghordy	Tier 4	Cluster 5	0	0	1	0	1
Manordeilo	Tier 4	Cluster 5	0	0	1	0	1
Cilycwm	Tier 4	Cluster 5	1	2	0	0	3
Total			12	9	18	15	54

Settlement	Tier	Cluster	2015/16	2016/17	2017/18	2018/19	Total
St Clears	Tier 2	Cluster 6	1	2	2	5	10
Whitland	Tier 2	Cluster 6	0	1	1	1	3
Laugharne	Tier 2	Cluster 6	0	1	1	0	2
Efailwen	Tier 3	Cluster 6	0	1	1	1	3
Llanboidy	Tier 3	Cluster 6	0	0	1	0	1
Llangynin	Tier 3	Cluster 6	1	0	0	1	2
Meidrim	Tier 3	Cluster 6	1	2	0	0	3
Pendine	Tier 3	Cluster 6	0	0	1	1	2
Llanfallteg	Tier 4	Cluster 6	0	0	2	0	2
Llansadurnen	Tier 4	Cluster 6	1	0	0	0	1
Cross Inn	Tier 4	Cluster 6	1	1	0	1	3
Total			5	8	9	10	32

### Non Defined Settlement

Non-Defined Settlement	Tier	Cluster	2015/16	2016/17	2017/18	2018/19	Total
Newchurch and Merthyr	Tier 5	No cluster	0	0	0	1	1
Hebron	Tier 5	No cluster	0	1	0	1	2
Pinged	Tier 5	No Cluster	0	0	0	1	1
Login	Tier 5	No cluster	1	1	0	0	2
HenllanAmgoed	Tier 5	No cluster	1	0	0	0	1
Total			2	2	0	3	7