# Carmarthenshire Local Access Forum

# 2016

# **Annual Report**

# **March 2017**

## Foreword to the Annual Report 2016

2016 has been a busy year for the Forum with 4 meetings, a significant number of items discussed, 2 presentations received and 3 new members recruited.

I feel the Forum has continued to make progress with increased awareness of what the Forum does and more input from various departments within Carmarthenshire County Council (CCC). However it is still apparent that more needs to be done to ensure the Forum is consulted on a regular basis with regards to all projects that affect access to the Countryside.

The Guidance for Local Authorities on Public Rights of Way (October 2016) produced by the Welsh Government has proved to be a useful document setting out in detail what Local Authorities must do when it comes to managing Public Rights of Way and interacting with the Forum. I would like to see CCC adopt this document and link it into the new Rights of Way Improvement Plan (ROWIP) that is currently being produced.

It has also been noted that the number of outstanding issues (maintenance & legal) reported within Carmarthenshire has been increasing as confirmed by the reports shown in Appendix 1. These reports, which started being produced in May 2016 show that Outstanding Maintenance Issues have increased by 8% and that Outstanding Legal Issues have increased by 11% over the 8 months up to the 13<sup>th</sup> January 2017. The Local Access Forum is concerned that these problems are increasing and urge the local authority to work towards reducing the numbers of outstanding issues.

2017 will be another busy year for the Forum with a significant amount of input needed on the new Rights of Way Improvement Plan for Carmarthenshire and some significant projects underway including the Towy Valley Cycle Route, which the Forum hopes it will be consulted on in more detail over the coming months.

I would like to thank Jonathan Tudor, Caroline Ferguson and their team for the time they have spent and advice that has been given to the forum as secretary and advisors for the past year.

I would also like to thank all forum members for the time and expertise they give to the forum. As shown in Appendix 4 many LAF members are also members of other organisations / committees and it is hoped that this will assist in taking the work of the LAF forward to a wider audience.

Mark Hadley Chairman Carmarthenshire Local Access Forum

## Introduction

The Carmarthenshire LAF was established in September 2002, and covers the County of Carmarthenshire, excluding the area of the Brecon Beacons National Park Authority for which their Western Area LAF has responsibility as shown in Appendix 3. The Local Authority had a statutory duty to establish the LAF as required by the Countryside & Rights of Way Act 2000.

The statutory function of the Forum is to advise the authority, Natural Resources Wales and others as to the improvement of public access to land in the area for the purpose of open-air recreation and the enjoyment of the area, with regards to the needs of land-management and the natural beauty of the area.

The remit of the Forum is now widened to advise not only the appointing authority (in our case Carmarthenshire County Council), the Highway Authority and other bodies as may be prescribed by regulations but to advise on the Public Rights of Way Improvement Plans, Wardening, the making of bylaws and long term exclusions and restrictions on access.

The views of the Forum should be sought on any new regulations under the Countryside and Rights of Way Act 2000, the management of the new rights of access, the strategic priorities for the public rights of way and cycle networks and all other forms of open air recreation.

Forum members are committed to attend outside groups if appropriate and are encouraged to do all they can to engage with the public.

All meetings of the Forum are open to the public. Minutes of meetings and other LAF details are available on the Carmarthenshire County Council website at: <u>http://www.carmarthenshire.gov.wales/home/residents/leisure-outdoor-activities/public-rights-of-way/local-access-forum/#.ViuVxZUvnIU</u>

The National Assembly for Wales regulations require appointing authorities to prepare an annual report for each LAF for which it is responsible as soon as possible after the end of the financial year. This report incorporates Natural Resources Wales' guidance on the production and content of Local Access Forum Annual Reports.

The annual report will serve several purposes:

- a) A summary record of the previous year's work. Minutes of individual meetings and other documents produced will give greater detail but the annual report will summarise the LAF's work.
- b) A work plan for the coming year. This will be the plan agreed between the LAF and the appointing authority, in accordance with regulation 16(2)(b). It is acknowledged that changing priorities and pressure of other work may prevent the plan being adhered to in full.

c) A 'publicity' document. The annual report must, by statute, be made available for public inspection and it must be available for the public to buy.

# The Year Reviewed

# **Reporting of the Statutory Function**

This section of the annual report focuses upon the LAF's performance of its statutory function during the year ending 31<sup>st</sup> December 2016 (December meeting held on 19<sup>th</sup> January 2017). This function, as included in the Countryside & Rights of Way Act 2000 is to advise:

- a) The appointing authority.
- b) Any body exercising functions under part I in relation to land in that area.
- c) If the appointing authority is a National Park Authority, the local highway authority for any part of that land, and
- d) Such other bodies as may be prescribed.

As to the improvement of public access to land in that area for the purposes of open-air recreation and enjoyment of the area.

The bodies mentioned in a) to d) above shall have regard, in carrying out their functions, to any relevant advice given to them by a LAF under this subsection or any other provision of this Act.

The LAF held 4 meetings in the period 1<sup>st</sup> January 2016 to 31<sup>st</sup> December 2016 (December Meeting Deferred to 19<sup>th</sup> January 2017). These meetings can be summarised as follows:

- 1) 18<sup>th</sup> February 2016 Carmarthen Leisure Centre
- 2) 12<sup>th</sup> May 2016 Carmarthen Leisure Centre
- 3) 22<sup>nd</sup> September 2016 Carmarthen Leisure Centre
- 8<sup>th</sup> December 2016 (Deferred to 19<sup>th</sup> January) Carmarthen Leisure Centre

# Matter Considered by the LAF 1<sup>st</sup> January – 31<sup>st</sup> December 2016 (19<sup>th</sup> January)

| 1. | Topic Considered:<br>Date(s) Considered: | New Members / Resignations<br>18 <sup>th</sup> February 2016, 12 <sup>th</sup> May 2016, 22 <sup>nd</sup><br>September 2016, 19 <sup>th</sup> January 2017  |
|----|--|---|
|    | Summary:                                 | Richard Leggett's new membership agreed<br>at the February meeting. Becky Chunising<br>stood down from the LAF on the 9 <sup>th</sup> March<br>2016. John Cook and Gerald Brown's new<br>membership agreed at the September<br>meeting.   |
| 2. | Topic Considered:<br>Date(s) Considered: | <b>Carmarthenshire Archive Service</b><br>18 <sup>th</sup> February 2016  |
|    | Summary:                                 | Item discussed confirming that CCC's<br>Executive Board had agreed for the<br>archives to remain in Carmarthenshire. The<br>Forum confirmed that the archive is<br>essential for applications to add rights of<br>way to the definitive map under section 53<br>of the CROW Act 2000. |
| 3. | Topic Considered:<br>Date(s) Considered: | <b>Dog Control Orders</b><br>18 <sup>th</sup> February 2016, 12 <sup>th</sup> May 2016, 22 <sup>nd</sup><br>September 2016  |
|    | Summary:                                 | The LAF confirmed support of the proposals<br>to control dogs in certain areas at the<br>February meeting. Copies of fact sheets<br>relating to the orders were handed to<br>members at the May meeting. Final copies<br>of the leaflets were handed out in the<br>September meeting. |
| 4. |  |   |
|    | Topic Considered:                        | NRW Targeted Consultation on Draft<br>Guidance for the Review of ROWIP's  |
|    | Topic Considered:<br>Date(s) Considered: | <b>Guidance for the Review of ROWIP's</b><br>18 <sup>th</sup> February 2016   |

5. **Brechfa Forest Wind Farm** Topic Considered: 18<sup>th</sup> February 2016, 12<sup>th</sup> May 2016, 22<sup>nd</sup> Date(s) Considered: September 2016, 19th January 2017 Summary: The LAF had received confirmation from RWE that they would meet if required. At the May meeting Jillie Gardiner gave an update relating to the connection phase of the project. At the September meeting it was confirmed that Bethan Edwards, **Development Project Manager for Brechfa** Wind Farm would attend the next meeting. Members were still expressing concerns with regards to lack of consultation regarding the project. It was also discussed that a member of the LAF should join NPower's community forum. Bethan Edwards and Martin Kelly presented to the January meeting regarding rights of way management during the construction phase of the project. At the January meeting members of the Forum asked that concerns regarding the lack of consultation on this project be conveyed to the Chief Executive. Following this a letter was sent to the Chief Executive and a meeting has been arranged in April with the relevant heads of service for each department where this matter will be discussed. **Glastir Advanced Permissive Route** 6. Topic Covered: Date(s) Considered: 18<sup>th</sup> February 2016 The LAF discussed a Glastir Route in Summary: Cilycwm. 7. Topic Covered: Active Travel 18th February 2016, 12th May 2016, 22nd Date(s) Considered: September 2016, 19th January 2017 At the February meeting the LAF asked for Summary: confirmation from NRW as to what extent local authorities should consult with the forum with regards to active travel routes. (No response has been received.) At the May meeting the LAF had still not received much information and asked Simon Charles to contact it regarding mapping of Active Travel routes. For the September meeting Simon Charles had confirmed that that the

> integrated network map wasn't complete & would be ready for the December meeting. It was confirmed in the January meeting that Simon Charles would be attending the February meeting. At the January meeting members of the Forum asked that concerns regarding the lack of consultation on the Carmarthen to Llandeilo cycle route project be conveyed to the Chief Executive. Following this a letter was sent to the Chief Executive and a meeting has been arranged in April with the relevant heads of service for each department where this matter will be discussed.

8.Topic Covered:<br/>Date(s) Considered:Diversion Order Process<br/>18th February 2016

Summary:

The process for diversion orders on rights of way was explained to the LAF.

Summary: A report regarding the Grant Improvement Works Programme was presented at the February meeting. Further reports were discussed at the May meeting. At the September meeting it was confirmed that CCC had spent £54,000 (ROWIP) and £70,000 (Joint Working Partnership) in the 2015/16 financial year. Funding for the 2016/17 financial year was also confirmed totalling £82,000. It was also confirmed that Ranger numbers had reduced and that it was likely community councils would be asked to maintain some paths in the future.

| 10. | Topic Covered:    | PROW Furniture (Gates / Stiles, etc) –<br>Responsibility                                  |
|-----|-------------------|---|
|     | Date (S) Covered: | 18 <sup>th</sup> February 2016  |
|     | Summary:          | The issue regarding who is responsible for maintaining furniture on rights was discussed. |

11. Topic Covered: LAF Annual Report

|     |                                    | nshire Local Access Forum<br>nual Report 2016   |
|-----|------------------------------------|---|
|     | Date(s) Covered:                   | 18 <sup>th</sup> February 2016, 12 <sup>th</sup> May 2016, 22 <sup>nd</sup><br>September 2016, 19 <sup>th</sup> January 2017                        |
|     | Summary:                           | It was agreed that the Annual Report is a useful document to help raise the profile of the LAF.   |
| 12. | Topic Covered:                     | Legal Case – Herrick v Kidner &<br>Somerset County Council 2010   |
|     | Date(s) Covered:                   | 18 <sup>th</sup> February 2016  |
|     | Summary:                           | This case related to use of the full width of a right of way and it was suggested it set a precedent for management of similar problems.            |
| 13. | Topic Covered:                     | Development of Tourism Destination<br>Plan  |
|     | Date(s) Covered:                   | 18 <sup>th</sup> February 2016  |
|     | Summary:                           | Jillie Gardiner commented that she had<br>attended a meeting of tourism ambassadors<br>and advised that the LAF will be included in<br>the process. |
| 14. | Topic Covered:<br>Date(s) Covered: | Sustrans Cycle Route in Burry Port<br>18 <sup>th</sup> February 2016  |
|     | Summary:                           | Jillie Gardiner mentioned the project with further information to follow at the next meeting.   |
| 15. | Topic Covered:                     | Natural Resources Wales (NRW)<br>Representatives  |
|     | Date(s) Covered:                   | 18 <sup>th</sup> February 2016  |
|     | Summary:                           | At the February meeting the LAF were<br>introduced to Glyn Lloyd-Jones who would<br>be NRW's representative at future LAF<br>meetings.              |
| 16. | Topic Covered:<br>Date(s) Covered: | <b>Abergaveny to Llandeilo Cycle Route</b><br>18 <sup>th</sup> February 2016  |
|     | Summary:                           | Mark Hadley explained that he had attended a meeting about this project.  |
| 17. | Topic Covered:                     | Planning – Nationally Significant<br>Development Projects   |
|     | Date(s) Covered:                   | 12 <sup>th</sup> May 2016, 22 <sup>nd</sup> September 2016  |

|     | Summary:                           | The LAF received a presentation in May<br>from Richard Jones (Development<br>Management Officer) from CCC regarding<br>the planning process relating to Nationally<br>Significant projects and specifically the<br>Brechfa Forest wind farms. The LAF<br>suggested in September that all planning<br>applications that are sent to the rights of<br>way team are forwarded to LAF members<br>via the Chair for comment. This was agreed<br>at the January meeting.  |
|-----|------------------------------------|---|
| 18. | Topic Covered:<br>Date(s) Covered: | ROWIP Funding<br>12 <sup>th</sup> May 2016  |
|     | Summary:                           | Caroline Ferguson confirmed that CCC had received a ROWIP funding letter confirming £54,607 of funding for the 2016 / 17 financial year.  |
| 19. | Topic Covered:<br>Date(s) Covered: | <b>BBNP Delegation Agreement</b><br>12 <sup>th</sup> May 2016, 22 <sup>nd</sup> September 2016, 19 <sup>th</sup><br>January 2017  |
|     | Summary:                           | At the May meeting Caroline Ferguson<br>outlined the position regarding the possible<br>alteration of the existing delegation<br>agreement with BBNP. At the September<br>meeting it was confirmed negotiations were<br>still ongoing. At the January meeting it was<br>confirmed that discussions were still<br>ongoing and that an agreement needs to be<br>in place before the start of the next financial<br>year. Members expressed concerns with<br>regards to the BBNP carrying out their<br>duties and how this new agreement may<br>affect the Forum. Following this a letter was<br>sent to the Chief Executive and a meeting<br>has been arranged in April with the relevant<br>heads of service for each department where<br>this matter will be discussed. |
| 20. | Topic Covered:<br>Date(s) Covered: | CCC Countryside Access Team<br>12 <sup>th</sup> May 2016, 22 <sup>nd</sup> September 2016, 19 <sup>th</sup><br>January 2017   |
|     | Summary:                           | An update was provided in May regarding<br>the structure of the Countryside Access unit<br>and members asked to be kept updated<br>with regards to vacant posts. At the<br>September meeting Alan Warner outlined   |

> that he was looking to gain approval to use contractors for annual grass cutting or to hand back maintenance to Community Councils. This would free up Ranger time for Capital works, minor enforcement and furniture improvement works. It was confirmed at the September meeting that there was no update with regards to the structure of the legal team. At the January meeting the forum were informed that the new structure for the maintenance team was in place and that a new part time assistant was starting in the legal team. The forum asked the chair to contact the Chief Executive outlining concerns regarding recruitment and its impact on the service. Following this request a letter was sent to the Chief Executive and a meeting has been arranged in April with the relevant heads of service for each department.

21. Topic Covered: Definitive Map / Legal Orders 2015/16 Dates(s) Covered: 12<sup>th</sup> May 2016, 22<sup>nd</sup> September 2016, 19<sup>th</sup> January 2017

Summary: A table of legal orders processed and outstanding was presented at the May meeting it was noted that the numbers of outstanding orders were increasing. Report provided at September meeting providing update. The report provided at the January meeting shows steady completion of PPO's but that DMMO's completion has not moved forward.

22. Topic Covered: Improving Opportunities to Access the Outdoors Green Paper – Summary of Response Received by Welsh Government 12<sup>th</sup> May 2016, 22<sup>nd</sup> September 2016

Issues regarding the green paper were discussed.

### 23. Topic Covered: Heart of Wales Line Walking Trail Proposal Date(s) Covered: 12<sup>th</sup> May 2016, 19<sup>th</sup> January 2017

Summary:

Summary: At the May meeting the project was outlined to LAF members and some leaflets handed out. At the January meeting Caroline

Ferguson confirmed that she had met with members of the project team and that CCC were working with the HOWLTA on the routes in Carmarthenshire.

24. Topic Covered: Bridges on Rights of Way Date(s) Covered: 12<sup>th</sup> May 2016, 22<sup>nd</sup> September 2016, 19<sup>th</sup> January 2017

Summary: Issues regarding the number of bridges requiring repair were discussed at the May meeting. At the September meeting Alan Warner confirmed that £450,000 would be available to repair bridges. It was confirmed at the January meeting that 9 bridges would be repaired / replaced in the next financial year. It was suggested that once works are complete these routes should be promoted.

### 25. Topic Covered: **ROWIP Review** Date(s) Covered: 22<sup>nd</sup> September

22<sup>nd</sup> September 2016, January 2017

Summary: The forum were informed at the September meeting that consultants would be used to undertake the review and that the forum would be involved in the consultation process. At the January meeting the forum were informed that Capita had been appointed as consultants to undertake the review and that things had progressed slowly. Forum members asked that the Chair contact the CCC Chief Executive to outline the forums concerns that the ROWIP may not be completed on time. Following this request a letter was sent to the Chief Executive and a meeting has been arranged in April with the relevant heads of service when this matter will be discussed. It was also discussed that it was likely Capita would attend the next forum meeting.

26. Topic Covered: Date(s) Covered:

Summary:

PROW Network Issues Report 22<sup>nd</sup> September 2016, 19<sup>th</sup> January 2017

At the September meeting reports regarding outstanding Maintenance and Legal Issues were distributed to the forum. It was requested that these be produced for every forum meeting. It was agreed that the outstanding issues appeared to be increasing and that this would be monitored at future meetings. It was agreed at the January meeting that the reports continued to show an increase in the number of outstanding issues and that this may relate to the number of vacant posts. The forum asked the Chair to contact the Chief Executive outlining these concerns. . Following this request a letter was sent to the Chief Executive and a meeting has been arranged in April with the relevant heads of service when this matter will be discussed.

- 27. Topic Covered: Volunteers Date(s) Covered:
  - 22<sup>nd</sup> September 2016

Geoffrey Williams informed the forum how Summary: the Ramblers Association (RA) use volunteers and confirmed that volunteers are insured by the RA. Members asked if volunteers could be used to help identify bridges that need repair.

28. Topic Covered: Cambrian Way Date(s) Covered:

22<sup>nd</sup> September 2016

Geoffrey Williams informed the Forum that he is a Trustee of the Cambrian Way and responsible for monitoring the route within Carmarthenshire and that way marking along the route is in the process of being improved.

29. Topic Covered: LAF Conference 2016 Date(s) Covered:

Summary:

Summary:

Summary:

19<sup>th</sup> January 2017

Geoffrey Williams / Mark Hadley gave an update regarding the LAF Conference that they had attended.

#### 30. Topic Covered: 3D Walking Campaign / Visit Wales Themes Date(s) Covered:

19th January 2017

This project related to the Welsh Government theme of 'Legends' for 2017. A number of LAF members had attended a presentation about Carmarthenshire promoting a number of walking routes under this theme. The project was due to be live in

January and the forum was informed that an update was expected shortly. The forum was informed that the 2018 theme would be the 'Sea'.

31. Revised Welsh Government PROW Topic Covered: Guidance 19th January 2017 Date(s) Covered: The forum discussed this document and it Summary: was explained that the guidance consolidates existing guidance and circulars into one catch-all document and references newer legislation such as the Active Travel Act. 32. Topic Covered: TRO's on Byways / UCR's 19th January 2017 Date(s) Covered: Summary: Mark Hadley expressed concerns that it would appear CCC is implementing TRO's over resolving problems.

# Other Chair / Deputy Chair / LAF Activities

List of other engagements carried out by the Chairperson / Deputy / Other LAF Members in pursuance of the aims of the forum:

| Date Ev  | vent Attended Natu                 | re of Attendance        | Attended By   |
|----------|------------------------------------|-------------------------|---|
| Date     | Event Attended                     | Nature of<br>Attendance | Attended By   |
| 19/04/16 | Byway User<br>Group Meeting        | LAF Members             | Mark Hadley,<br>Karen Burch,<br>Jane Evans,<br>Caroline<br>Ferguson               |
| 12/10/16 | Byway User<br>Group Meeting        | LAF Members             | Mark Hadley,<br>Karen Burch,<br>Jane Evans,<br>Caroline<br>Ferguson               |
| 19/10/16 | LAF Conference<br>2016             | LAF Members             | Mark Hadley,<br>Geoffrey<br>Williams, Jillie<br>Gardiner,<br>Caroline<br>Ferguson |
| 24/10/16 | 3 D Walking<br>Campaign<br>Meeting | LAF Members             | Mark Hadley,<br>Jillie Gardiner,<br>Caroline Evans,<br>Caroline<br>Ferguson       |

# LAF Committees / Other Meetings

LAF regulation 13 allows for the establishment of committees of a LAF. The Forum established the following committees / attended the following meetings in 2016:

No other meetings apart from those highlighted above were attended in 2016.

# Presentations to the LAF

The following presentations were given to the LAF in 2016:

1. 12<sup>th</sup> May 2016 – Richard Jones (Development Management Officer) Carmarthenshire County Council – Gave a presentation regarding 'Planning – Nationally Significant Development Projects'.

 19<sup>th</sup> January 2017 – Bethan Edwards (Development Project Manager for Brechfa Wind Farm) and Martin Kelly – Gave a presentation regarding the construction phase of the Brechfa wind farm and management of public rights of way during construction.

# <u>Work Plan 2017</u>

Regulation 16(2)(b) requires that a LAF annual report includes a programme of works which have been agreed between the forum and the appointing authority, which the forum plans to undertake during the next twelve months. The following items are included for 2017:

1. Items expected to be referred to the LAF by other bodies:

## Local Authority:

It is anticipated that the following items will be discussed with CCC in 2017:

- Active Travel
- Towy Valley Cycleway Project
- ROWIP Review
- Planning
- Grant Improvement Works Programme
- Improved Communication Between Council Departments and the LAF
- Carmarthenshire County Council Countryside Access Legal and Maintenance Department Staffing Structures
- Brecon Beacons National Park Delegation Agreement
- Regular updates on the grant improvements programme and right of way work undertaken by the authority.
- Updates at each meeting with regards to outstanding maintenance and legal issues.

## Welsh Assembly Government and Natural Resources Wales

It is anticipated that the following items will be referred to the LAF by the Welsh Assembly in 2017:

• ROWIP Review Process

The following are matters that NRW and WAG anticipate that they will refer to LAF's during the year. This is for guidance only and may change to reflect work priorities. **It should not be taken as definitive.** In addition Local Authorities and National Park Authorities will refer matters to LAF's. LAF members themselves should also be encouraged to put forward agenda items.

- Engagement with other organisations.
- Publicising the LAF and its work.

- Influence Monitoring the impact of advice and recommendations.
- Work Plan for the year.
- Membership.
- Role and governance of the LAF.
- Look at support for LAF's.

# 2. Items Proposed by LAF Members and Others:

LAF members have requested that the following items be discussed in 2017:

- Recruitment of other members of the public / groups that are not represented on the LAF including a Disability User Group Representative.
- Heart of Wales Line Walking Trail
- Visit Wales Featured Themes
- Brechfa Wind Farm
- Public Service Boards Forum Involvement
- CCC Use of TRO's

# Proposed Meetings in 2017

The proposed schedule for meetings in 2017 is as follows:

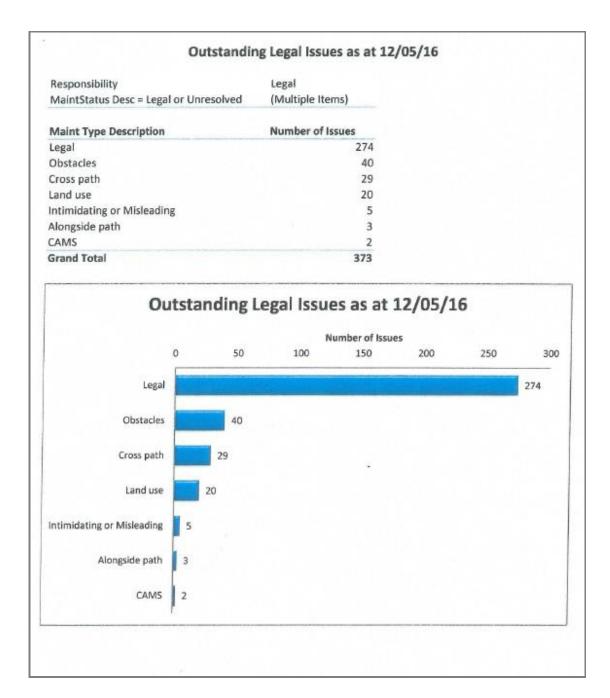
- 16<sup>th</sup> February 2017 Carmarthen Leisure Centre
- 11<sup>th</sup> May 2017 Tywi Centre Llandeilo
- 21<sup>st</sup> September 2017 Carmarthen Leisure Centre (TBC)
- 7<sup>th</sup> December 2017 Tywi Centre Llandeilo (TBC)

# Appendices

# Appendix 1 Outstanding Maintenance and Legal Issues Reports

# <u>12/05/16</u>

| Responsibility<br>MaintStatus De  | esc = Lega         | l or Unre | solved                | Maint<br>(Multiple It        | ems)                                     |         |       |     |
|---|--------------------|-----------|-----------------------|------------------------------|--|---------|-------|-----|
| Maint Type De   | scription          |           |                       | Number of                    | Issues                                   |         |       |     |
| Cross path  |                    |           |                       |                              | 298                                      |         |       |     |
| Sign roadside   |                    |           |                       |                              | 264                                      |         |       |     |
| Gate  |                    |           |                       |                              | 157                                      |         |       |     |
| Stile   |                    |           |                       |                              | 111                                      |         |       |     |
| Bridge  |                    |           |                       |                              | 104                                      |         |       |     |
| Terrain   |                    |           |                       |                              | 101                                      |         |       |     |
| Sign not road   |                    |           |                       |                              | 79                                       |         |       |     |
| Vegetation  |                    |           |                       |                              | 74                                       |         |       |     |
| Survey  |                    |           |                       |                              | 20                                       |         |       |     |
| Other   |                    |           |                       |                              | 19                                       |         |       |     |
| Steps   |                    |           |                       |                              | 8  |         |       |     |
| Missing   |                    |           |                       |                              | 8  |         |       |     |
| All and the second  |                    |           |                       |                              | 4  |         |       |     |
|   |                    |           |                       |                              | 2  |         |       |     |
| Boardwalk<br>Grand Total  | )utsta             | nding     | Main                  | tenance                      | 3<br>1250                                | at 12/0 | 95/16 |     |
| Boardwalk<br>Grand Total  | <b>)utsta</b>      | nding     | Maint                 |                              | 1250                                     |         |       | 350 |
| Boardwalk<br>Grand Total  |                    |           |                       | Numb                         | 1250<br>Issues as<br>er of Issues        | at 12/0 | 300   | 350 |
| Boardwalk<br>Grand Total<br>C<br>Cross path   |                    |           |                       | Numb                         | 1250<br>Issues as<br>er of Issues        | 250     | 300   | 350 |
| Boardwalk<br>Grand Total<br>C<br>Cross path<br>Sign roadside  |                    |           |                       | Numb<br>150                  | 1250<br>Issues as<br>er of Issues<br>200 | 250     | 300   | 350 |
| Boardwalk<br>Grand Total<br>Cross path<br>Sign roadside<br>Gate   |                    |           |                       | Numb<br>150                  | 1250<br>Issues as<br>er of Issues        | 250     | 300   | 350 |
| Boardwalk<br>Grand Total<br>Cross path<br>Sign roadside<br>Gate<br>Stile  |                    |           | 100                   | Numb<br>150<br>1<br>1<br>111 | 1250<br>Issues as<br>er of Issues<br>200 | 250     | 300   | 350 |
| Boardwalk<br>Grand Total<br>Cross path<br>Sign roadside<br>Gate<br>Stile<br>Bridge  |                    |           | 100                   | Numb<br>150<br>111<br>04     | 1250<br>Issues as<br>er of Issues<br>200 | 250     | 300   | 350 |
| Boardwalk<br>Grand Total<br>Cross path<br>Sign roadside<br>Gate<br>Stile<br>Bridge<br>Terrain   |                    |           | 100                   | Numb<br>150<br>111<br>04     | 1250<br>Issues as<br>er of Issues<br>200 | 250     | 300   | 350 |
| Boardwalk<br>Grand Total<br>Cross path<br>Sign roadside<br>Gate<br>Stile<br>Bridge<br>Terrain<br>Sign not road                                  |                    |           | 100<br>11<br>10<br>79 | Numb<br>150<br>111<br>04     | 1250<br>Issues as<br>er of Issues<br>200 | 250     | 300   | 350 |
| Boardwalk<br>Grand Total<br>Cross path<br>Sign roadside<br>Gate<br>Stile<br>Bridge<br>Terrain<br>Sign not road<br>Vegetation                    |                    |           | 100                   | Numb<br>150<br>111<br>04     | 1250<br>Issues as<br>er of Issues<br>200 | 250     | 300   | 350 |
| Boardwalk<br>Grand Total<br>Cross path<br>Sign roadside<br>Gate<br>Stile<br>Bridge<br>Terrain<br>Sign not road<br>Vegetation<br>Survey          | 20                 |           | 100<br>11<br>10<br>79 | Numb<br>150<br>111<br>04     | 1250<br>Issues as<br>er of Issues<br>200 | 250     | 300   | 350 |
| Boardwalk<br>Grand Total<br>Cross path<br>Sign roadside<br>Gate<br>Stile<br>Bridge<br>Terrain<br>Sign not road<br>Vegetation<br>Survey<br>Other |                    |           | 100<br>11<br>10<br>79 | Numb<br>150<br>111<br>04     | 1250<br>Issues as<br>er of Issues<br>200 | 250     | 300   | 350 |
| Boardwalk<br>Grand Total<br>Cross path<br>Sign roadside<br>Gate<br>Stile<br>Bridge<br>Terrain<br>Sign not road<br>Vegetation<br>Survey          | 20                 |           | 100<br>11<br>10<br>79 | Numb<br>150<br>111<br>04     | 1250<br>Issues as<br>er of Issues<br>200 | 250     | 300   | 350 |
| Boardwalk<br>Grand Total<br>Cross path<br>Sign roadside<br>Gate<br>Stile<br>Bridge<br>Terrain<br>Sign not road<br>Vegetation<br>Survey<br>Other | 20                 |           | 100<br>11<br>10<br>79 | Numb<br>150<br>111<br>04     | 1250<br>Issues as<br>er of Issues<br>200 | 250     | 300   | 350 |
| Cross path<br>Sign roadside<br>Gate<br>Stile<br>Bridge<br>Terrain<br>Sign not road<br>Vegetation<br>Survey<br>Other<br>Steps<br>Missing         | 0<br>20<br>19<br>8 |           | 100<br>11<br>10<br>79 | Numb<br>150<br>111<br>04     | 1250<br>Issues as<br>er of Issues<br>200 | 250     | 300   | 350 |



# <u>20/09/16</u>

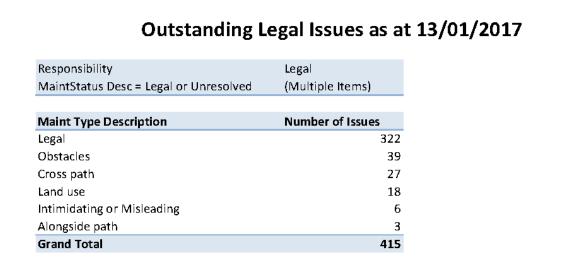
| Responsibility<br>MaintStatus Desc =   | Legal or Unresolv | Maint<br>ved (Multi           | ple Items)         |          |  |                  |
|--|-------------------|-------------------------------|--------------------|----------|--|------------------|
| Maint Type Descrip   | tion              | Numb                          | er of Issues       |          |  |                  |
| Cross path   |                   |                               | 280                |          |  |                  |
| Sign roadside  |                   |                               | 265                |          |  |                  |
| Gate   |                   |                               | 139                |          |  |                  |
| Stile  |                   |                               | 121                |          |  |                  |
| Bridge   |                   |                               | 109                |          |  |                  |
| Vegetation   |                   |                               | 108                |          |  |                  |
| Terrain  |                   |                               | 103                |          |  |                  |
| Sign not road  |                   |                               | 87                 |          |  |                  |
| Survey   |                   |                               | 20                 |          |  |                  |
| Other  |                   |                               | 14                 |          |  |                  |
| Steps  |                   |                               | 9                  |          |  |                  |
| Missing  |                   |                               | 9                  |          |  |                  |
| Boardwalk  |                   |                               | 3                  |          |  |                  |
| Alongside path   |                   |                               | 3                  |          |  |                  |
| Litter   |                   |                               | 1                  |          |  |                  |
| Grand Total  | standing M        | laintenan                     | 1271<br>ice Issues | as at 20 | /09/16                                   |                  |
| Grand Total  | standing M        |                               |                    |          | /09/16                                   |                  |
| Grand Total  | standing M        |                               | ce Issues          |          | <b>/09/16</b><br>250                     | 300              |
| Grand Total<br>Outs  |                   | N                             | ICE ISSUES         |          | n an |                  |
| Grand Total<br>Outs  |                   | N                             | ICE ISSUES         |          | 250                                      | 300<br>280<br>65 |
| Grand Total<br>Outs<br>Cross path  |                   | N                             | ICE ISSUES         |          | 250                                      | 280              |
| Grand Total<br>Out:<br>Cross path<br>Sign roadside   |                   | 100                           | tumber of Issues   |          | 250                                      | 280              |
| Grand Total<br>Out:<br>Cross path<br>Sign roadside<br>Gate   |                   | 100                           | Iumber of Issues   |          | 250                                      | 280              |
| Grand Total<br>Out:<br>Cross path<br>Sign roadside<br>Gate<br>Stile  |                   | N<br>100                      | Iumber of Issues   |          | 250                                      | 280              |
| Grand Total<br>Out:<br>Cross path<br>Sign roadside<br>Gate<br>Stile<br>Bridge  |                   | N<br>100<br>101<br>109        | Iumber of Issues   |          | 250                                      | 280              |
| Grand Total<br>Out:<br>Cross path<br>Sign roadside<br>Gate<br>Stile<br>Bridge<br>Vegetation  |                   | N<br>100<br>100<br>109<br>108 | Iumber of Issues   |          | 250                                      | 280              |
| Grand Total<br>Out:<br>Cross path<br>Sign roadside<br>Gate<br>Stile<br>Bridge<br>Vegetation<br>Terrain   |                   | N<br>100<br>109<br>108<br>103 | Iumber of Issues   |          | 250                                      | 280              |
| Grand Total<br>Out:<br>Cross path<br>Sign roadside<br>Gate<br>Stile<br>Bridge<br>Vegetation<br>Terrain<br>Sign not road<br>Survey  | 50                | N<br>100<br>109<br>108<br>103 | Iumber of Issues   |          | 250                                      | 280              |
| Grand Total<br>Out:<br>Cross path<br>Sign roadside<br>Gate<br>Stile<br>Bridge<br>Vegetation<br>Terrain<br>Sign not road<br>Survey  | 50                | N<br>100<br>109<br>108<br>103 | Iumber of Issues   |          | 250                                      | 280              |
| Grand Total Out: O Cross path Sign roadside Gate Stile Bridge Vegetation Terrain Sign not road Survey Other O  | 50                | N<br>100<br>109<br>108<br>103 | Iumber of Issues   |          | 250                                      | 280              |
| Grand Total<br>Out:<br>O<br>Cross path<br>Sign roadside<br>Gate<br>Stile<br>Bridge<br>Vegetation<br>Terrain<br>Sign not road<br>Survey<br>Other<br>Steps 9                 | 50                | N<br>100<br>109<br>108<br>103 | Iumber of Issues   |          | 250                                      | 280              |
| Grand Total<br>Out:<br>0<br>Cross path<br>Sign roadside<br>Gate<br>Stile<br>Bridge<br>Vegetation<br>Terrain<br>Sign not road<br>Survey<br>Other<br>Steps<br>9<br>Missing 9 | 50                | N<br>100<br>109<br>108<br>103 | Iumber of Issues   |          | 250                                      | 280              |

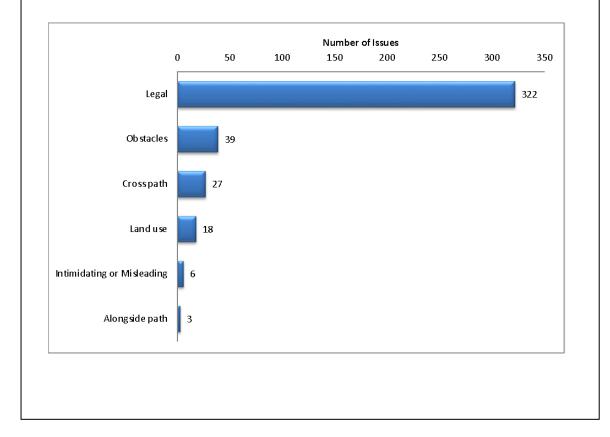
| Responsibility<br>MaintStatus Desc = Legal or Unresolved |   | Legal   |                  |             |          |     |  |
|--|---|---------|------------------|-------------|----------|-----|--|
|  |   | (Multip | (Multiple Items) |             |          |     |  |
| Maint Type Description                                   |   |         | Numbe            | r of Issues |          |     |  |
| Legal  |   |         |                  |             | 88       |     |  |
| Obstacles<br>Cross path                                  |   |         |                  |             | 38<br>28 |     |  |
| Land use   |   |         |                  |             | 19       |     |  |
| Intimidating or Misleadin                                | g |         |                  |             | 5        |     |  |
| Alongside path   |   |         |                  |             | 3        |     |  |
| Grand Total  |   |         |                  | 38          | 31       |     |  |
| Legal  |   |         |                  |             |          | 288 |  |
| Obstacles  |   | 38      |                  |             |          |     |  |
| Cross path   |   | 28      |                  |             |          |     |  |
| Land use   |   | 19      |                  |             |          |     |  |
| ntimidating or Misleading                                | 5 |         |                  |             |          |     |  |
| Alongside path   | 3 |         |                  |             |          |     |  |

# <u>13/01/17</u>

Г

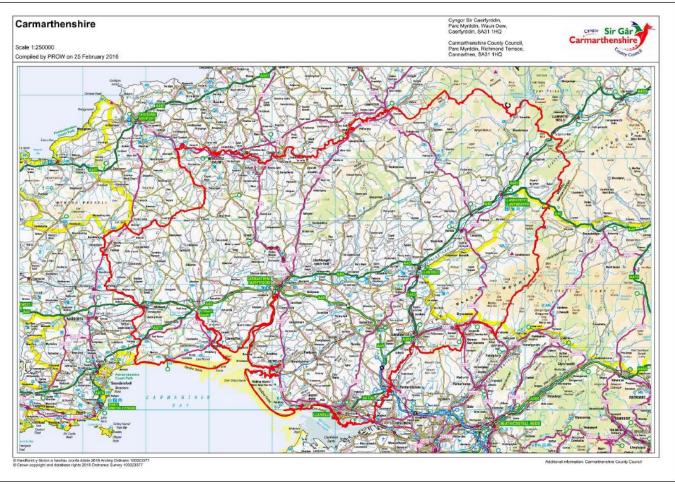
| Responsibility     |               |           | Maint  |                   |             |     |     |     |
|--------------------|---------------|-----------|--------|-------------------|-------------|-----|-----|-----|
| MaintStatus Desc = | Legal or Unre | esolved   | (Multi | ole Items)        |             |     |     |     |
| Maint Type Descrip | tion          |           | Numb   | er of Issue       | s           |     |     |     |
| Cross path         |               |           |        |                   | 287         |     |     |     |
| Sign roadside      |               |           |        |                   | 266         |     |     |     |
| Gate               |               |           |        |                   | 147         |     |     |     |
| Stile              |               |           |        |                   | 134         |     |     |     |
| Bridge             |               |           |        |                   | 114         |     |     |     |
| Vegetation         |               |           |        |                   | 108         |     |     |     |
| Terrain            |               |           |        |                   | 106         |     |     |     |
| Sign not road      |               |           |        |                   | 94          |     |     |     |
| Survey<br>Other    |               |           |        |                   | 20<br>15    |     |     |     |
| Other<br>Missing   |               |           |        |                   | 15<br>10    |     |     |     |
| Steps              |               |           |        |                   | 10          |     |     |     |
| Alongside path     |               |           |        |                   | 4           |     |     |     |
| Boardwalk          |               |           |        |                   | 3           |     |     |     |
| Grand Total        |               |           |        |                   | 1315        |     |     |     |
| 0                  | 50            | 100       |        | umber of Is<br>50 | sues<br>200 | 250 | 300 | 350 |
| Cross path 📘       |               | +         |        | +                 | +           | +   | 287 |     |
| -                  |               |           |        | )                 | ļ           |     |     |     |
| Sign roadside      |               |           | 1      | 1                 |             |     | 266 |     |
| Gate               |               |           |        | 147               |             |     |     |     |
| Stile              |               |           | 13     | 4                 |             |     |     |     |
| Bridge             |               |           | 114    |                   |             |     |     |     |
| Vegetation         |               |           | 108    |                   |             |     |     |     |
| Terrain            |               | <b></b> 1 | L06    |                   |             |     |     |     |
| Sign not road      |               | 94        |        |                   |             |     |     |     |
| Survey             | 20            |           |        |                   |             |     |     |     |
| Other              | 15            |           |        |                   |             |     |     |     |
| o arer             | 10            |           |        |                   |             |     |     |     |
| Missing 🗖          |               |           |        |                   |             |     |     |     |
| Missing            | 7             |           |        |                   |             |     |     |     |
| Steps 盲            |               |           |        |                   |             |     |     |     |
|                    |               |           |        |                   |             |     |     |     |





# Appendix 2 – Appointing Authority Details

| Name of Appointing Authority: | Carmarthenshire County Council   |
|-------------------------------|--|
| Area Covered by LAF:          | The whole of Carmarthenshire<br>except that part which lies within the<br>Brecon Beacons National Park.  |
| Secretary:                    | Caroline Ferguson, Acting<br>Countryside Access Manager,<br>Countryside Recreation and Access<br>Unit, Carmarthenshire County<br>Council, Mynydd Mawr Woodland<br>Park, Heol Hirwaun Olau, Tumble,<br>Carmarthenshire, SA14 6HU. |
| Telephone:                    | 01554 742216 (ext 2216)  |
| E-Mail:                       | CFerguson@carmarthenshire.gov.uk   |





# <u>Key</u>

Area Surrounded in Red = Carmarthenshire Area Surrounded in Yellow = Section of County in Brecon Beacons National Park (Not Covered by Carmarthenshire LAF)

# Appendix 4 – Membership / Recruitment Details

In accordance with Regulation 3 of the Countryside Access (LAF) (Wales) Regulations 2001, all members of a forum are appointed for three years from the date of the first meeting of a three year cycle that a forum exists for.

At the meeting of 26<sup>th</sup> February 2015 Mark Hadley was elected as Chair and Karen Burch was elected as Vice Chair. The following table contains brief details of the membership up to 31<sup>st</sup> December 2016.

| Name         | Date<br>Appointed<br>to LAF | Date LAF<br>Membership<br>Terminated | Brief Background Details<br>/ Interests |
|--------------|-----------------------------|--------------------------------------|---|
| Mark Hadley  | 26 / 02/15                  | N/A                                  | Tourism, Walking,                       |
| (Chair)      |                             |                                      | Motorised Access                        |
| Karen Burch  | 26/02/15                    | N/A                                  | Equestrian Access,                      |
| (Vice Chair) |                             |                                      | Tourism                                 |

| Jonathan Tudor<br>(Secretary)                   | 26/02/15  | 25/05/16 | Countryside Access<br>Manager, Carmarthenshire<br>County Council         |
|---|-----------|----------|--|
| Caroline<br>Ferguson<br>(Interim<br>Secretary)  | 12/05/16  | N/A      | Interim Countryside Access<br>Manager, Carmarthenshire<br>County Council |
| Alan Warner<br>(Council<br>Appointed<br>Member) | 26/02/15  | N/A      | Countryside Operations<br>Manager, Carmarthenshire<br>County Council     |
| Edward Percy                                    | 26/02/15  | N/A      | Motorised Access   |
| Caroline Evans                                  | 26/02/15  | N/A      | Landscape / Ecology<br>Protection, Tourism, Open<br>Access               |
| Eric Jones                                      | 26/02./15 | N/A      | Farming  |
| Jillie Gardiner                                 | 26/02/15  | N/A      | Equestrian Access,<br>Tourism  |
| Chris Rankin                                    | 26/02/15  | N/A      | Horse Riding / Driving<br>Access, Landowner                              |
| Keith Morgan                                    | 26/02/15  | N/A      | Local Community Council,<br>Farming                                      |
| Glyn Evans                                      | 26/02/15  | N/A      | Farming  |
| Eric Davies                                     | 26/02015  | N/A      | Farming  |
| David Stacey                                    | 26/02/15  | N/A      | Cycling, Countryside<br>Management, Agricultural<br>Environment          |
| Becky<br>Chunisingh                             | 21/05/15  | 09/03/16 |  |
| Jane Evans                                      | 19/11/15  | N/A      | British Horse Society  |
| Richard<br>Leggett                              | 19/11/15  | N/A      | Carmarthen Ramblers  |
| Geoffrey<br>Williams                            | 19/11/15  | N/A      | Walking  |
| John Cook                                       | 22/09/16  | N/A      | Llanelli Ramblers  |
| Gerald Brown                                    | 22/09/16  | N/A      | Farming  |

The LAF Members attended the following LAF meetings in 2016:

| Name                             | 18/02/16 | 12/05/16 | 22/09/16  | 08/12/16<br>(19/01/16) |
|----------------------------------|----------|----------|-----------|------------------------|
| Mark Hadley<br>(Chair)           | Yes      | Yes      | Yes       | Yes                    |
| Karen Burch<br>(Vice Chair)      | No       | Yes      | Apologies | Yes                    |
| Jonathan<br>Tudor<br>(Secretary) | Yes      | N/A      | N/A       | N/A                    |
| Caroline<br>Ferguson             | Yes      | Yes      | Yes       | Yes                    |

| (Interim<br>Secretary)               |           |           |           |           |
|--------------------------------------|-----------|-----------|-----------|-----------|
| Alan Warner<br>(Council<br>Appointed | Apologies | Apologies | Yes       | Apologies |
| Member)                              |           |           |           |           |
| Edward<br>Percy                      | Apologies | Yes       | Apologies | Apologies |
| Caroline<br>Evans                    | Apologies | Apologies | Yes       | Yes       |
| Eric Jones                           | No        | No        | No        | No        |
| Jillie Gardiner                      | Yes       | Yes       | Yes       | Apologies |
| Chris Rankin                         | Yes       | No        | Yes       | Yes       |
| Keith Morgan                         | Apologies | Yes       | Yes       | Apologies |
| Glyn Evans                           | Yes       | Yes       | Yes       | No        |
| Eric Davies                          | Apologies | Apologies | Apologies | No        |
| David Stacey                         | Apologies | Yes       | Apologies | Apologies |
| Becky<br>Chunisingh                  | No        | Resigned  | N/A       | N/A       |
| Jane Evans                           | Yes       | No        | Yes       | Apologies |
| Richard<br>Leggett                   | Yes       | Yes       | Apologies | Yes       |
| Geoffrey<br>Williams                 | Yes       | Apologies | Yes       | Yes       |
| John Cook                            | N/A       | N/A       | Yes       | No        |
| Gerald Brown                         | N/A       | N/A       | Yes       | Yes       |

<u>Key</u> Yes

Attended meeting

Apologies Apologies of non-attendance received

No Did not attend meeting & no apologies received

N/A Person was not a LAF member at this meeting.

A number of advisors / members of the public have attended LAF meetings / given apologies throughout the year as shown in the table below.

| Name                   | Organisation         | Meetings Attended        |
|------------------------|----------------------|--------------------------|
| Jane Tibbott           | Welsh Government     |                          |
| Phil Stone             | Natural Resources    | 18/02/16                 |
|                        | Wales                |                          |
| Councillor Deryk Cundy | CCC Chair of         | Apologies for 18/02/16,  |
|                        | Community Scrutiny   | Apologies 19/01/17       |
|                        | Committee            |                          |
| Nigel Powell           | CCC                  | 18/02/16                 |
| Glyn Lloyd-Jones       | Natural Resources    | 18/02/16, 19/01/17       |
|                        | Wales                |                          |
| Richard Jones          | CCC Development      | 12/05/16                 |
|                        | Management Officer   |                          |
| Peter Stopp            | Member of the Public | 12/05/16                 |
| Marie George           | Natural Resources    | Apologies for 12/05/216, |
|                        | Wales                | Apologies for 22/09/16,  |

|                |                      | Apologies 19/01/17 |
|----------------|----------------------|--------------------|
| Lucy Pugh      | CCC Countryside      | 22/09/16           |
|                | Access Assistant     |                    |
| Martin Kelly   | CCC                  | 19/01/17           |
| Bethan Edwards | Innogy (Brechfa Wind | 19/01/117          |
|                | Farm)                |                    |
| Jason Lawday   | CCC Countryside      | 19/01/17           |
|                | Access Assistant     |                    |

# LAF Members – Representation in Other Organisations / Committees

| Name              | Organisations / Committees  |
|-------------------|---|
| Mark Hadley       | Green Lane Association Member, Trail Riders   |
|                   | Fellowship Member, Carmarthenshire Byway Users<br>Group, Carmarthenshire Tourism Association Member |
| Karen Burch       | British Horse Society Member, Carmarthenshire   |
|                   | Byway Users Group   |
| Edward Percy      | Green Lane Association Member,  |
| Caroline Evans    | Carmarthenshire Tourism Association Member  |
| Eric Jones        |   |
| Jillie Gardiner   | Carmarthenshire Tourism Association Member  |
| Chris Rankin      | British Horse Society Member  |
| Keith Morgan      | TBC   |
| Glyn Evans        | TBC   |
| Eric Davies       | TBC   |
| David Stacey      | TBC   |
| Jane Evans        | British Horse Society Member, Carmarthenshire   |
|                   | Byway Users Group   |
| Richard Leggett   | Carmarthen Ramblers Member  |
| Geoffrey Williams | Cambrian Way Trust Committee Member, Heart of   |
|                   | Wales Line Travellers Association Committee Member,   |
|                   | Ramblers Association Member   |
| John Cook         | Ramblers Association Member   |
| Gerald Brown      | TBC   |

# Appendix 5

## LAF Annual Report Distribution List

CCC Website CCC Libraries CCC Customer Care Centres Community Councils CCC Members CCC Chief Executive & Directors Carmarthenshire Tourist Association Ceredigion Ramblers Association Pembroke Ramblers Association Llanelli Ramblers Association Dinefwr Ramblers Association Carmarthen and District Ramblers Association Lampeter Ramblers Association Carmarthenshire Riders

**British Horse Society** Green Lane Association Treadlightly Trail Riders Fellowship Welsh Trail Riders Association Auto Cycle Union British Motorcyclists Association Sustrans Cymru Natural Resources Wales Farmers Union of Wales National Farmers Union Neighbouring Authority LAF's National Trust **Open Spaces Society** Byway & Bridleways Trust **British Driving Society** Cyclists Touring Club LARA (Land Access & Recreation Association)

# Appendix 6

# **Further Reading**

# LAF Annual Reports

All appointing authorities are required by statute to produce annual reports. These can be obtained from the relevant LAF secretary. Agendas, minutes and other papers are also available for individual LAF meeting at: <u>http://www.carmarthenshire.gov.wales/home/residents/leisure-outdoor-</u> <u>activities/public-rights-of-way/local-access-forum/#.ViuVxZUvnIU</u>

## Government Act

Countryside and Rights of Way Act 2000; The Stationery Office Ltd (2000).

### National Assembly Wales

The Countryside Access (Local Access Forums)(Wales) Regulations 2001;

The Stationery Office Limited (2002).

Guidance for Local Authorities on Public Rights of Way (October 2016)

## Natural Resources Wales

LAF Guidance 1: The Establishment of Local Access Forums – Advice and Best Practice Guidance (2002).

LAF Guidance 2: The Role Duties and Functions of Local Access Forums (2002)

# Appendix 7

## Glossary

The list below shows the full definitions for the acronyms used throughout this annual report:

| LAF           | Carmarthenshire Local Access Forum         |
|---------------|--|
| CCC           | Carmarthenshire County Council             |
| NRW           | Natural Resources Wales                    |
| ROWIP         | Rights of Way Improvement Plan             |
| PPO's         | Public Path Orders                         |
| DMMO's        | Definitive Map Modification Orders         |
| HOWLTA        | Heart of Wales Line Travellers Association |
| RA            | Ramblers Association                       |
| TRO's         | Traffic Regulation Orders                  |
| CROW Act 2000 | Countryside and Rights of Way Act 2000     |