

Contents

	Page
1. The Welsh Index of Multiple Deprivation (WIMD) 2014	1
2. What are Lower Super Output Areas (LSOAs)?	1
3. What is an Index?	1-2
4. WIMD Indicators	2-3
5. The Construction of WIMD	4
6. The Carmarthenshire Summary	5-18
Appendix	19-22

WIMD 2014 - Carmarthenshire Summary

1. The Welsh Index of Multiple Deprivation 2014

WIMD is the Welsh Government's official measure of relative deprivation for small areas in Wales. It is designed to identify those small areas where there are the highest concentrations of several different types of deprivation. <u>Deprivation is the lack of access to opportunities and resources which we might expect in our society. This can be in terms of material goods or the ability of an individual to participate in the normal social life of the community.</u>

2. What are lower super output areas (LSOAs)?

Wales has been broken down into 1,909 small areas called Lower Super Output Areas or LSOAs. Although very different in geographical size, they have an average population of 1,600 people. This is to make fairer comparisons between areas located in different parts of Wales. There are 112 LSOAs in Carmarthenshire.

3. What is an Index?

An Index is a group of separate measurements which are combined into a single number. They are designed to show changes in a complicated variable like industrial output, prices or in this case deprivation. An index then allows comparisons between different values – in the case of WIMD the comparison is between LSOAs. WIMD is currently made up of eight separate domains (or types) of deprivation.

Deprivation Type	Weighting in WIMD
Income	23.5%
Employment	23.5%
Health	14%
Education	14%
Access to Services	10%
Community Safety	5%
Physical Environment	5%
Housing	5%

Each of the domains include several indicators of deprivation. WIMD ranks all small areas in Wales from 1 (most deprived) to 1,909 (least deprived). It does not provide a measure of the level of deprivation in an area.

4. WIMD Indicators

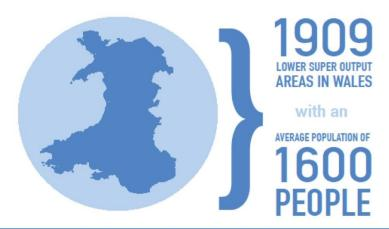
The indicators used to produce the WIMD results are listed below in their domains.

Domain	Indicators
Income	Percentage of population in income deprivation. Defined as those who are either:
	 An adult, or dependent child of an adult, in receipt of income related benefits
	 An adult, or dependent child of an adult, in receipt of Working and Child Tax Credits, with income less than 60% of the Wales median
	An Asylum Seeker.
Employment	Percentage of working-age population in receipt of employment related benefits.
Health	Cancer incidence (indirectly age-sex standardised)
	Long Term Limiting illness (indirectly age-sex standardised)
	Low Weight Single Births (live births less than 2.5kg)
	All Cause Death Rate (indirectly age-sex standardised)
Education	Key Stage 2 Capped Point Score
	Key Stage 4 Capped Point Score
	Key Stage 4 Level 2 Inclusive
	Repeat Absenteeism
	 Proportion of people not entering Higher Education aged 18-19
	Number of Adults aged 25-64 with No Qualifications
Access to	Average of public and private travel times to food shops
Services	Average of public and private travel times to GP Surgeries

Domain	Indicators				
	Average of public and private travel times to Primary schools				
	Average of public and private travel times to Secondary schools				
	Average of public and private travel times to Post Office				
	Average of public and private travel times to Public Library				
	Average of public and private travel times to Pharmacies				
	Average of public and private travel times to Petrol Stations (private transport only)				
	Average of public and private travel times to Leisure Centre				
Community	Police Recorded Burglary				
Safety	Police Recorded Criminal Damage				
	Police Recorded Theft				
	Police Recorded Violent Crime				
	Fire Incidences				
	Anti Social Behaviour (ASB)				
Physical	Flood Risk				
Environment:	Air Emissions				
	Air Concentration				
	Proximity to Waste Disposal and Industrial Sites				
Housing:	Proportion of people living in overcrowded households (bedrooms measure)				
	Proportion of people living in households with no central heating.				

5. The Construction of WIMD

WELSH INDEX OF MULTIPLE DEPRIVATION (WIMD) 2014



THE OFFICIAL MEASURE OF RELATIVE DEPRIVATION FOR SMALL AREAS IN WALES

MORE IMPORTANT

INCOME

EMPLOYMENT

HEALTH

EDUCATION

ACCESS TO SERVICES COMMUNITY SAFETY PHYSICAL ENVIRONMENT

HOUSING

















WIMD OVERALL RANK

MOST DEPRIVED AREA

WIMD RANKS

LEAST DEPRIVED AREA

1909

DO'S

WIMD CAN BE USED FOR:

Comparing overall deprivation rank of small areas

Comparing 8 domains (types) of deprivation

Comparing proportion of local authority small areas that are very deprived

DONT'S

WIMD CAN'T BE USED FOR:

Saying how much more deprived one area is from another Comparing ranks over time (as it's a relative measure) Comparing with other UK countries

Measuring affluence (lack of deprivation is not the same as affluence)



www.wales.gov.uk/wimd

6. Carmarthenshire's Summary

Carmarthenshire has 112 LSOAs (Lower Super Output Areas). The results from WIMD 2014 show that Carmarthenshire has 25 LSOAs that are within the 30% most deprived areas in Wales. The majority of these areas (60%) are located in the Llanelli region (15 LSOAs) with 20% in the Amman area (5 LSOAs), 12% in the Gwendraeth area (3 LSOAs) and 8% located in the Carmarthen area (2 LSOAs).

Percentage of LSOAs by deprivation rank category – Overall Index (2	014)
% LSOAs ranked in the 10% most deprived LSOAs in the Overall Index	5%
% LSOAs ranked in the 20% most deprived LSOAs in the Overall Index	6%
% LSOAs ranked in the 30% most deprived LSOAs in the Overall Index	12%
% LSOAs ranked in the 30-50% most deprived LSOAs in the Overall Index	30%
% LSOAs ranked in the 50% least deprived LSOAs in the Overall Index	47%

In Carmarthenshire we have 5 areas that are in the 10% most deprived in Wales:

- Tyisha 2
- Llwynhendy 3
- Bigyn 4

and 7 areas in the 20% most deprived:

- Glanymor 1
- Carmarthen Town North 2
- Llwynhendy 2
- Ammanford 1

- Glanymor 4
- Tyisha 3
- Trimsaran 1
- Glaymor 2
- Lliedi 3

and 13 areas highlighted as being in the 30% most deprived in Wales:

- Kidwelly 1
- Pembrey 2
- Glanymor 3
- Carmarthen Town South 1
- Felinfoel
- Burry Port 2
- Glanamman 1

- Tyisha 1
- Ammanford 2
- Glanamman 2
- Elli 2
- Pontamman 1
- Llangyndeyrn 1.

The area which is ranked as the most deprived area in Carmarthenshire is Tyisha 2 and the area which is ranked as least deprived is Hendy 1.

Analysis of the data informs us that in some areas whole electoral wards are among the 30% of the most deprived areas in Wales, namely Ammanford, Felinfoel, Glanymor, Glanamman and Tyisha.

In the Access to Services Domain Cynwyl Gaeo in Carmarthenshire is the area which is the most deprived in Wales, followed very closely by Llanegwad 2 and Trelech which are the 4th and 5th most deprived in Wales respectively. (See Graph 1 and 2).

7. LSOAs within the 30% most deprived in Wales – Overall Index

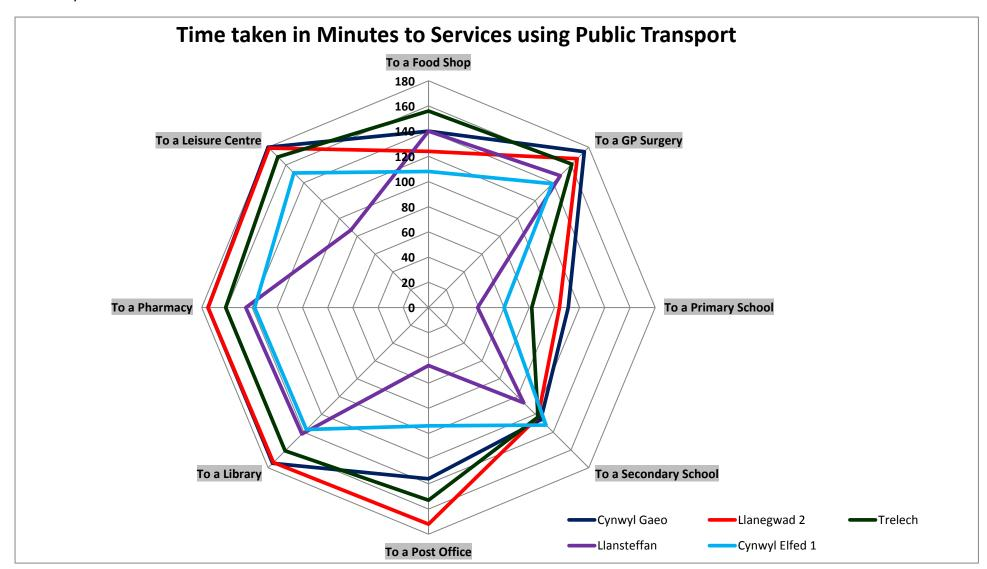
WIMD 2011		
Tyisha 2	44	
Bigyn 4	75	
Glanymor 3	131	
Glanymor 1	156	
Tyisha 3	161	
Llwynhendy 3	171	
Glanymor 2	192	
Hengoed 2	256	
Llwynhendy 2	259	
Lliedi 3	273	
Carmarthen Town North 2	342	
Ammanford 1	373	
Trimsaran 1	383	
Burry Port 2	394	
Felinfoel	419	
Pembrey 2	422	
Bynea 2	473	
Llangyndeyrn 1	504	
Tyisha 1	510	
Kidwelly 1	531	
Elli 2	532	
Saron 1	541	
Llannon 1	554	
Glanamman 1	556	
Carmarthen Town South 1	566	

WIMD 2014		
Tyisha 2	55	
Bigyn 4	124	
Llwynhendy 3	125	
Glanymor 4	154	
Tyisha 3	187	
Glanymor 1	194	
Carmarthen Town North 2	266	
Ammanford 1	291	
Llwynhendy 2	294	
Trimsaran 1	320	
Glanymor 2	349	
Lliedi 3	358	
Pembrey 2	400	
Kidwelly 1	403	
Glanymor 3	423	
Carmarthen Town South 1	464	
Felinfoel	475	
Glanamman 1	478	
Burry Port 2	479	
Tyisha 1	505	
Ammanford 2	534	
Glanamman 2	539	
Elli 2	543	
Pontamman 1	554	
Llangyndeyrn 1	560	

10% Most deprived	20% Most deprived	30% Most deprived

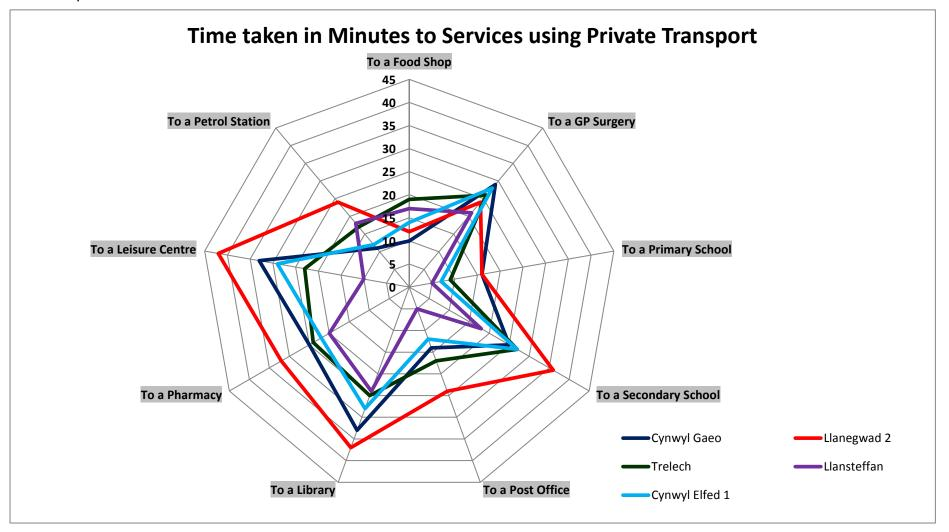
8. Access to Services Domain, by Public Transport

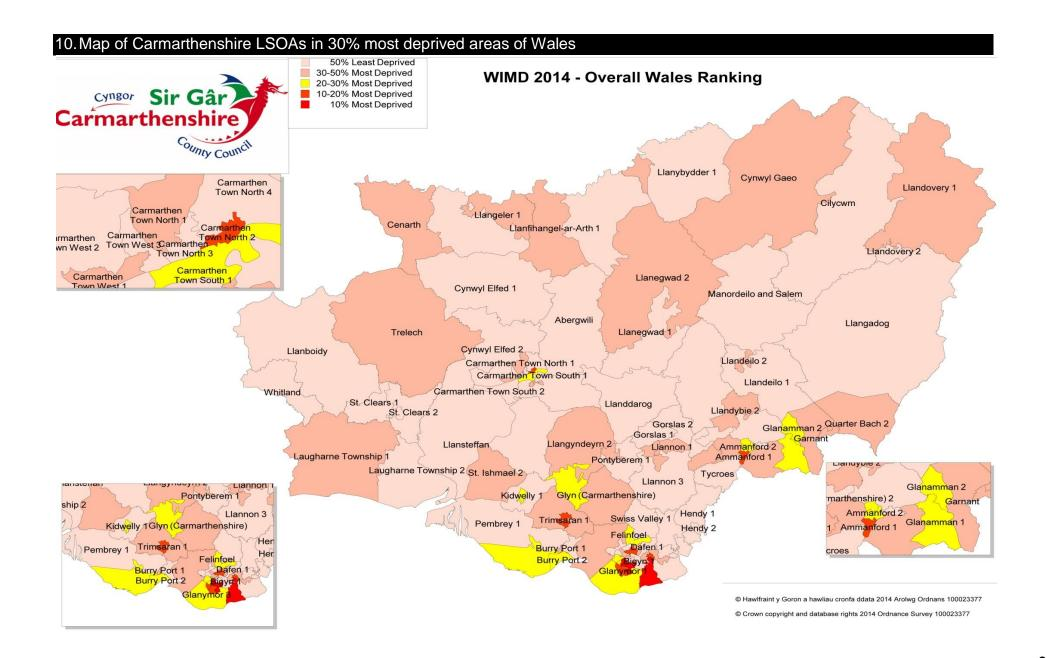
Graph 1:



9. Access to Services Domain, by Private Transport

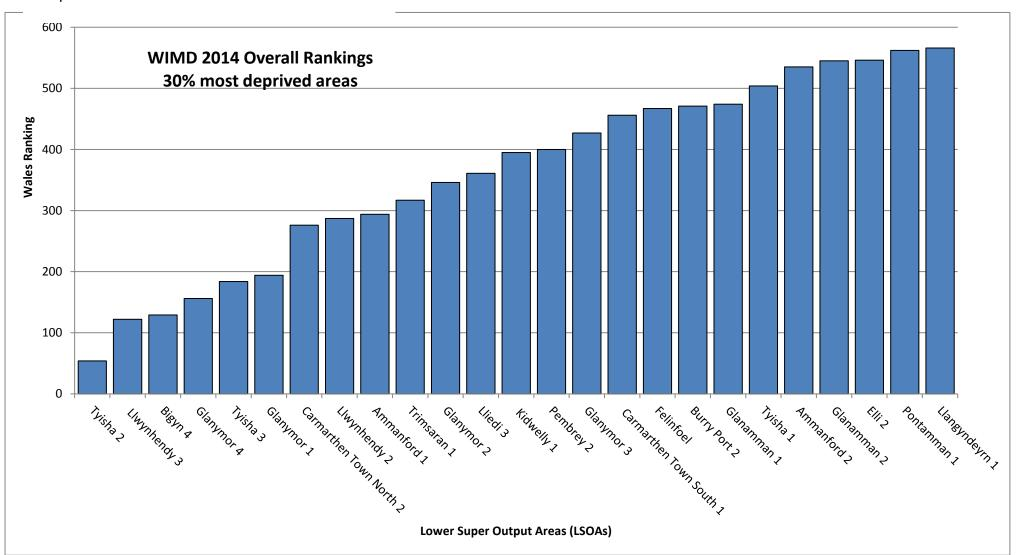
Graph 2:





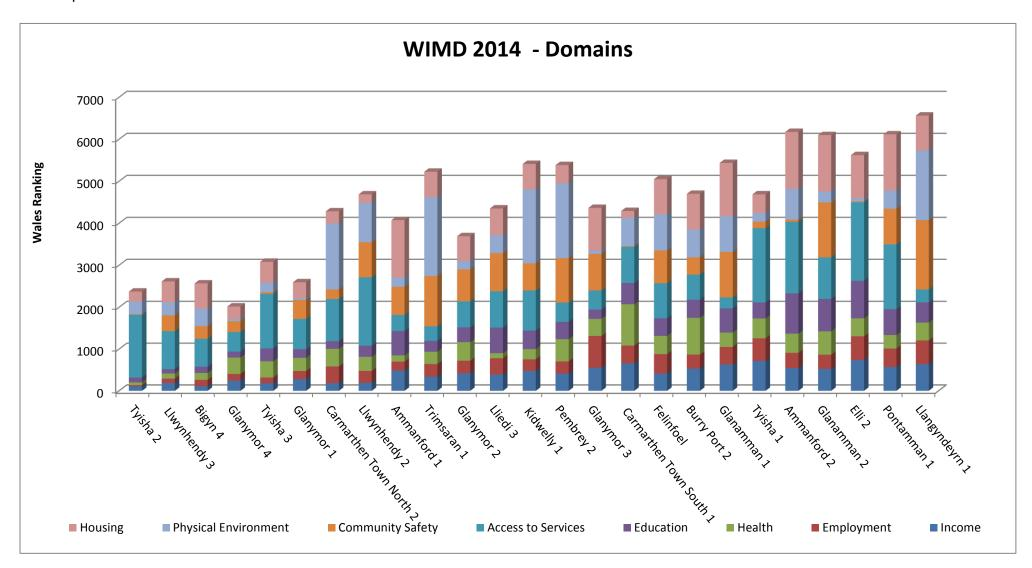
11. Carmarthenshire LSOAs within the 30% most deprived in Wales

Graph 3:



12. LSOAs in Carmarthenshire within the 30% most deprived in Wales - Domains

Graph 4:



13.LSOAs in Carmarthenshire within the 10% most deprived in Wales

CARMARTHENSHIRE LSOAs (10% most deprived)	Tyis	sha 2	Llwynh	endy 3	Big	yn 4	Glany	mor 4	Tyis	ha 3
DOMAINS ↓	Wales Ranking	Carms Ranking								
WIMD 2014 Overall Index	55	1	125	3	124	2	154	4	187	5
Income	114	2	202	6	99	1	238	7	193	4
Employment	28	1	104	2	152	4	157	5	137	3
Health	64	1	122	3	166	5	395	15	390	14
Education	115	2	103	1	150	4	141	3	306	10
Access to Services	1503	99	912	77	669	65	471	50	1304	94
Community Safety	17	1	379	11	301	10	257	9	40	4
Physical Environment	300	17	311	19	421	23	50	2	228	12
Housing	238	6	496	18	598	30	303	10	497	19

14. Top 10 most deprived LSOAs by domain, ranked at Carmarthenshire level

Income

Rank	LSOAs
1	Bigyn 4
2	Tyisha 2
3	Carmarthen North 2
4	Tyisha 3
5	Llwynhendy 2
6	Llwynhendy 3
7	Glanymor 4
8	Glanymor 1
9	Trimsaran 1
10	Lliedi 3

Employment

Rank	LSOAs
1	Tyisha 2
2	Llwynhendy 3
3	Tyisha 3
4	Bigyn 4
5	Glanymor 4
6	Glanymor 1
7	Ammanford 1
8	Kidwelly 1
9	Llwynhendy 2
10	Pembrey 2

Health

Rank	LSOAs
1	Tyisha 2
2	Lliedi 3
3	Llwynhendy 3
4	Ammanford 1
5	Bigyn 4
6	Kidwelly 1
7	Trimsaran 1
8	Glanymor 1
9	Quarter Bach 1
10	Pontamman 1

Education

Rank	LSOAs		
1	Llwynhendy 3		
2	Tyisha 2		
3	Glanymor 4		
4	Bigyn 4		
5	Carmarthen Town North 2		
6	Glanymor 1		
7	Glanymor 3		
8	Trimsaran 1		
9	Llwynhendy 2		
10	Tyisha 3		

Access to services

Rank	LSOAs
1	Cynwyl Gaeo
2	Llanegwad 2
3	Trelech
4	Llansteffan
5	Cynwyl Elfed 1
6	Llanboidy
7	Llangadog
8	Laugharne Township 1
9	Cilycwm
10	St. Ishmael 2

Community Safety

Rank	LSOAs
1	Tyisha 2
2	Carmarthen Town South 1
3	Elli 2
4	Tyisha 3
5	Ammanford 2
6	Lliedi 1
7	Tyisha 1
8	Carmarthen Town North 2
9	Glanymor 4
10	Bigyn 4

Physical Environment

Rank	LSOAs
1	Glanymor 1
2	Glanymor 4
3	Elli 2
4	Bynea 1
5	Glanymor 3
6	Carmarthen Town South 2
7	Llanybydder 2
8	Glanymor 2
9	Tyisha 1
10	Carmarthen Town West 1

Housing

Rank	LSOAs
1	Llanegwad 2
2	Carmarthen Town South 1
3	Llanfihangel-ar-Arth 1
4	Llwynhendy 2
5	Cilycwm
6	Tyisha 2
7	Trelech
8	Cynwyl Elfed 1
9	Carmarthen Town North 2
10	Glanymor 4

15. Areas of Carmarthenshire in Wales top 30% most deprived by Domain

10% Most Deprived	20% Most Deprived	30% Most Deprived

INCOME	
LSOA	Wales Ranking
Bigyn 4	99
Tyisha 2	114
Carmarthen Town North 2	156
Tyisha 3	193
Llwynhendy 2	195
Llwynhendy 3	202
Glanymor 4	238
Glanymor 1	286
Trimsaran 1	359
Lliedi 3	380
Pembrey 2	407
Glanymor 2	431
Felinfoel	437
Ammanford 1	456
Dafen 2	479
Kidwelly 1	501
Burry Port 1	508
Glanamman 2	513
Quarter Bach 1	524
Glanymor 3	532
Llangeler 1	542
Burry Port 2	549
Ammanford 2	554
Pontamman 1	556

EMPLOYMEN	NT
LSOA	Wales Ranking
Tyisha 2	28
Llwynhendy 3	104
Tyisha 3	137
Bigyn 4	152
Glanymor 4	157
Glanymor 1	197
Ammanford 1	215
Kidwelly 1	278
Llwynhendy 2	285
Pembrey 2	292
Trimsaran 1	300
Glanymor 2	301
Burry Port 2	335
Glanamman 2	341
Ammanford 2	365
Lliedi 3	389
Carmarthen Town North 2	400
Glanamman 1	419
Carmarthen Town South 1	427
Burry Port 1	439
Pontamman 1	442
Felinfoel	463
Llandybie 2	504
Lliedi 1	513
Garnant	519
Tyisha 1	544
Carmarthen Town North 1	561
Elli 2	567
Llangyndeyrn 1	568

HEALTH		EDUCATION	
LSOA	Wales Ranking	LSOA	Wales Ranking
Tyisha 2	64	Llwynhendy 3	103
Lliedi 3	121	Tyisha 2	11
Llwynhendy 3	122	Glanymor 4	14
Ammanford 1	150	Bigyn 4	150
Bigyn 4	166	Carmarthen Town North 2	183
Kidwelly 1	244	Glanymor 1	209
Trimsaran 1	296	Glanymor 3	22
Glanymor 1	315	Trimsaran 1	25
Quarter Bach 1	316	Llwynhendy 2	26
Pontamman 1	323	Tyisha 3	30
Bigyn 1	329	Glanymor 2	35!
Llwynhendy 2	338	Tyisha 1	38
Glanamman 1	345	Carmarthen Town North 1	40
Tyisha 3	390	Pembrey 2	41
Glanymor 4	395	Felinfoel	42
Glanymor 3	410	Burry Port 2	43
Saron 1	416	Llannon 1	432
Carmarthen Town North 2	421	Kidwelly 1	44.
Llannon 1	423	Pontyberem 2	44
Llangyndeyrn 1	429	Llangyndeyrn 1	48
Elli 2	430	Carmarthen Town South 1	50
Felinfoel	437	Bynea 2	53
Glanymor 2	445	Dafen 2	560
Ammanford 2	461		
Penygroes 2	468		
Tyisha 1	475		
Trimsaran 2	502		
Garnant	515		
Glyn	518		
Pembrey 2	535		
Bynea 2	538		
Elli 1	550		
Glanamman 2	561		

ACCESS TO SERVICES			
LSOA	Wales Ranking	LSOA	Wales Ranking
Cynwyl Gaeo	1	Llangunnor 2	218
Llanegwad 2	4	Trimsaran 2	225
Trelech	5	Llangyndeyrn 2	226
Llansteffan	19	Whitland	238
Cynwyl Elfed 1	20	Laugharne Township 2	257
Llanboidy	25	Glanamman 1	261
Llangadog	30	Glyn	271
Laugharne Township 1	40	Saron 1	274
Cilycwm	47	Llangunnor 1	285
St. Ishmael 2	50	Llanybydder 2	303
Llangeler 2	66	Betws	305
Manordeilo and Salem	68	Llangyndeyrn 1	308
Llandovery 1	81	Kidwelly 2	323
Llanegwad 1	88	St. Clears 2	333
Llangeler 1	97	Llandybie 2	344
Cynwyl Elfed 2	105	Trimsaran 1	350
Llanfihangel Aberbythych	121	Saron 2	370
Cenarth	128	Ammanford 1	385
Llanfihangel-ar-Arth 2	137	Llangennech 2	393
Llanddarog	141	Hengoed 2	411
Llanybydder 1	143	Bynea 1	424
Llanfihangel-ar-Arth 1	147	Glanymor 3	457
Abergwili	171	Pembrey 2	459
Llandeilo 1	182	Glanymor 4	471
Llannon 3	184	Llandybie 1	496
St. Ishmael 1	189	Penygroes 2	514
		Swiss Valley 2	517
		Quarter Bach 2	518
		Carmarthen Town South 2	542
		Llannon 2	544
		Swiss Valley 1	553
		Pontyberem 1	569

COMMUNITY	SAFETY	PHYSICAL ENVIRONMENT	
LSOA	Wales Ranking	LSOA	Wales Ranking
Tyisha 2	17	Glanymor 1	44
Carmarthen Town South 1	18	Glanymor 4	50
Elli 2	21	Elli 2	72
Tyisha 3	40	Bynea 1	75
Ammanford 2	53	Glanymor 3	79
Lliedi 1	120	Carmarthen Town South 2	177
Tyisha 1	156	Llanybydder 2	188
Carmarthen Town North 2	227	Glanymor 2	201
Glanymor 4	257	Tyisha 1	202
Bigyn 4	301	Carmarthen Town West 1	211
Llwynhendy 3	379	Ammanford 1	220
Burry Port 2	412	Tyisha 3	228
Glanymor 1	452	Hengoed 1	244
Bigyn 1	462	Glanamman 2	258
Bigyn 2	520	Elli 1	283
Carmarthen Town North 3	546	Bigyn 1	284
		Tyisha 2	300
		Dafen 1	303
		Llwynhendy 3	311
		Llandybie 1	361
		Llangeler 1	387
		Llangennech 3	395
		Bigyn 4	421
		Lliedi 3	428
		Pontamman 1	430
		Hengoed 2	446
		Carmarthen Town West 2	465
		Llangadog	472
		Carmarthen Town West 3	499
		Saron 2	507
		Llwynhendy 1	510
		Llandybie 2	520

Llandovery 2

HOUSING	
LSOA	Wales Ranking
Llanegwad 2	68
Carmarthen Town South 1	164
Llanfihangel-ar-Arth 1	196
Llwynhendy 2	201
Cilycwm	203
Tyisha 2	238
Trelech	240
Cynwyl Elfed 1	280
Carmarthen Town North 2	292
Glanymor 4	303
Lliedi 1	332
Llanboidy	351
Glanymor 1	377
Pembrey 2	435
Tyisha 1	447
Bigyn 2	473
Trimsaran 2	490
Llwynhendy 3	496
Tyisha 3	497
Llangeler 1	503
Llangadog	510
Llandovery 1	516
Carmarthen Town West 3	519
Llangeler 2	534
Quarter Bach 2	535
Laugharne Township 1	549
Cenarth	554

Appendix:

1. How the Index is constructed:

The Index has three main components:

- the Index itself, which is a set of ranks;
- the ranks of the eight types of deprivation, or domains, from which the overall Index is constructed; and
- the underlying indicators, which are directly measurable, and which are combined to create the domain ranks. Many, but not all, of the indicators are produced as rates. The units depend on what is being measured.

2. Deprivation

Deprivation is the lack of access to opportunities and resources which we might expect in our society. The domains listed above relate to both material and social aspects of deprivation. Material deprivation is having insufficient physical resources – food, shelter, and clothing – necessary to sustain a certain standard of life. Social deprivation refers to the ability of an individual to participate in the normal social life of the community.

3. Multiple Deprivation

Multiple Deprivation refers to more than one type of deprivation. An area is multiply deprived if, for more than one of these domains, the area has a concentration of people experiencing that type of deprivation. Generally speaking, the greater the number of domains for which there are high concentrations of deprivation then the greater the overall deprivation in an area. This does not necessarily mean that the same people suffer multiple types of deprivation in the area, although we would expect there to be significant overlap.

4. Area-based Measure

Area-based measure: WIMD is calculated for all small areas (Lower layer Super Output Areas – LSOAs) in Wales. Following the 2011 Census, 1909 LSOAs were defined in Wales and they have an average population of 1600 people. WIMD is based on indicators that consider the aggregate characteristics of the people living in the area and, in some cases, the characteristics of the area itself (for example, the Physical Environment domain).

5. Relative Measure

Relative measure: The Index provides a way of identifying areas in the order of least to most deprived. It does not provide a measure of the level of deprivation in an area, but rather whether an area is more or less deprived relative to all other areas in Wales; so we can identify which areas are more (or less) deprived than others, but not by how much.

6. Using WIMD

Use of WIMD 2014 data is accompanied by a 'health warning'. First, WIMD is a relative measure used solely to indicate the rank of a LSOA against all such output areas in Wales. It does not state the extent to which an area is more or less deprived than others. Second, time-series analysis – that is, comparison of 2011 and 2014 data – should not be performed because:

- → new geographical output areas have been developed in the period following the publication of 2011 data, therein changing the composition of geographical areas (e.g. Glanymor 3 & 4) and increasing the number of LSOAs. This makes any comparison inequitable.
- → Some data sources used in the calculation of each WIMD domain have changed, or new indicators added.

WIMD can be used for:

- Comparing overall deprivation ranks for each small area or a group of them (like those in a Local Authority), so that they can be put in order from the most to the least deprived;
- Comparing ranks among the separate domains of deprivation for the small areas;
- Comparing two or more local authorities (or other groups of aggregated small areas) by looking at the proportion of the small areas in the Local Authority in the most deprived (say) ten per cent in all of Wales;
- By using the underlying indicator data (although not the WIMD rankings themselves) it is possible to analyse change over time (published on Stats Wales)

Important applications of previous indexes include:

- Development and monitoring of the Communities First programme;
- Calculation of school families and as a contextual factor in annual school value added calculations:
- Measurement of health inequalities;
- Local government needs assessments;
- Planning of neighbourhood police resourcing.

7. Aggregating to Larger Geographies

It is not possible to aggregate the ranks to larger geographies by taking an average of the ranks of the small areas. This is because of the way in which the Index is constructed. There are two ways of comparing larger geographies:

- (a) Calculate the proportion of small areas in a larger geography which are in the most deprived (say) 10 or 20 per cent of areas in Wales. This has been done for local authorities in our analysis and interactive product.
- (b) Use the underlying individual indicators, which can be aggregated (as published on StatsWales).

8. Communities First

Communities First is the Welsh Government's Community Focused Tackling Poverty Programme. The programme concentrates on the 10% most deprived communities in Wales, as defined by the Welsh Index of Multiple Deprivation (WIMD) 2011. The Carmarthenshire Communities First Cluster is based on these areas and other LSOAs in the 20% most deprived.

Below are the Communities First LSOA's (2014):

Ammanford 1

Bigyn 4

Felinfoel

Glanymor 1,2,3 & 4 (2011 Glanymor 3, now 3 & 4)

Hengoed 2 (2014 Hengoed 2, now incorporates 2011 Hengoed 2 & 3)

Lliedi 3

Llwynhendy 2 & 3

Trimsaran

Tyisha 2 & 3.

Communities First Clusters support projects and initiatives which help to narrow the economic, health and the education and skills gaps between the most deprived and more affluent communities, ensuring that the most vulnerable individuals, families and groups in those communities are supported in these areas.

Contact Details for Communities First Carmarthenshire:

communitiesfirst@carmarthenshire.gov.uk

01554 784847

This document was updated on 20/06/2017 by:

Lesley Rees Policy Research & Information Officer Customer Focus & Policy 01267 224462

<u>Ilrees@carmarthenshire.gov.uk</u>

& Richard Reynolds

Graduate Trainee, Information, Consultation & Engagement

Customer Focus & Policy

01267 224692

rcreynolds@carmarthenshire.gov.uk